# ELTHAN ROAD DISTRICT.

ASSESSMENT For the Year ending Oct. 14th, 1862.



# RATE OF ASSESSMENT AS FOLLOWS:Cultivation Land6d. per Acre.Pasture Land $\frac{1}{2}$ d. per Acre.Unalienated Pasture Land $\frac{1}{8}$ d. per Acre.Estimated Annual Value of Buildings, 6d. in the Pound.

£ . .

....





}..

### ending, October 14th, 1862.

0

	. and					A	rrears.		Tota to be	l Amou Collect	int ted.	Exc	used.		Uno	ccupie	d.	Unc	ollected	1.	A Actually
£	s.	d.	£	s.	d.	£	s.	d,	£	s.	d.	£	s.	d.	£	ş.	d.	£	5.	d.	£
															N.						
															-						
	£	L S.	L s. d.				£ s. d. £ s. d. £	£ s. d. £ s. d. £ s.		£ s. d. £ s. d. £ s. d. £	£ s. d. £ s. d. £ s. d. £ s.	£ s. d. £ s. d. £ s. d. £ s. d.	£ s. d. £ s. d. £ s. d. £ s. d. £	£ s. d. £ s.	£ s. d. £ b. d.	£ s. d. £	£ s. d. £ s.	E s d E s d E s d E s d E s d E s d E s d			


Amount ally Collected.

s. d.

Remarks.

Cultivation Where Situated. Description. Owner. Land. No. Occupier. Acres. 1 Rolt Mundy for Forter Lower Henty. Farm 183 2 and Wennedy Hugh Gladd yarra 3 Henry Stooke H. Stooke 36 " John Brown J. Brown Jower Plenty 00 Askmend R. Martin 28 6 Tom West Som West betham J. E. Falkiner J. E. Falkin 25 barries over to fol 18 367 1296

ELTHAM ROAT



ending, October 14th, 1862.

- Same		Rate				1	A	rrears.			l Amor Collec		Ex	cused.		Un	occupie	ed.	Un	collecte	d.	Actual
and a second	£	s.	d.		s.	d.	£	s,	xd,	£	s.	d.	£	s.	d.	£	ş.	d.	£	s.	d.	£
- and a state	-	14 7	- 6			-	*	2	-	5	- 1	-	_	9	2		-	_	-			H
and the second	5	5	3-000				-							-								UT .
A State	-	2	9	5	10	9	~	-	-	5	10	9	~	2	5	'n	2	2	~		-	-
	-	18	2 -									-										
	5	-	11																			
-			9	- /	1 87	8	-	-	-	/	8	8	-	1	2	~	~	1	-	5		/
		10	6	-	2	4	5	1	-	2	2	6	• ~	~	~		~	2		~	-	2
		14		_ ~	æ					æ	æ	0										~
T.	-	14	2	/	13	2	1		-	/	13	2		5	2	2	ł	-	~	2	y	1
-	5	S																				
	-	-			9		-	1	-	-	9	-	~	2	5	2	7	1	-	3	~	5
1	5	12	6																			
	-	-	10	-	13	4	-		-	-	13	4	~	-	~		-	~	~ 1	~	n	~
3	//	17	5	- 11	17	5		5	-	11	17	5	- 5	9	2	~	~	-	~	5	-	11
								10 × 20 7 1	and a second second	AND TRANSFERRE	- Contraction of the	CONTRACTOR OF THE	Contraction and and and and and and and and and an	Western Contents		Constant State State State	Constraint of the		And the second se			


(1/

Amount ally Collected. Remarks. s. d. 10 10 breechanged 20 acres mot 10 9 88 26 13 2 9 13 4 83

Cultivation Land. No. Where Situated. Description. Occupier. Owner. dout 4 Acres. D'Cha! Juter b. Juter Blast shop betham G. Fletcher Hut 10 abel blayton a blayton 11 Tho Welliams & Williams 12 13 John Morris J. Morris 14 hon Hatton hom Hatton 15 Sam! Dagley J. Pageter 16 Tho matchell a Restand 17 J. Hawlings J. Hawlings 18 Jaac Mackelyn J. Macklyn 19 Edwo Locke E. Locke n 20 Gaac Buggs J. Buggs 11 21 Warsen heal W. Real 6. E. Sambersk 22 m barried over to fol 18

12

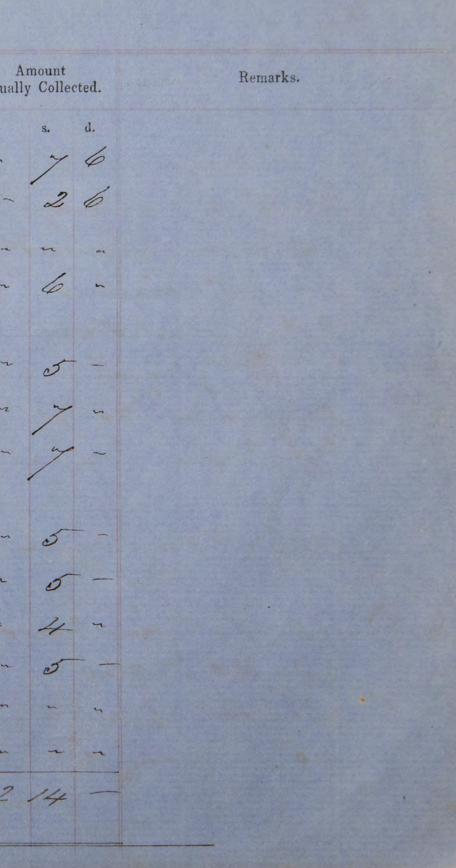




ending, October 14th, 1862.


						A	rrears.			l Amou Collect		Exc	cused.		Ung	occupied	ł. <sub>.</sub>	Unc	ollected	ι.	Actual
£	s.	d.	£	8.	d	£	s.	d.	£	8.	d.	£	<b>\$</b> .	d.	£	ş.	d.	£	s.	d.	£
~	7	6	2	7	6	5	-	-	~	7	6	-	5	5		~	-	~	~	~	~
-	2	6	-	2	6	~	-	-	L	2	6	~	-	~	-	7	-	-	~	~	1
-	3	6	-	3	6	-	1	-	7	3	6	n	3	6	~			-	-	~	-
-	6	1	~	6	-	~	-	~	-	6	-	~	2	2		-	2	~	~	~	~
~	.3	6	5	3	6	2	-		-	3	6	7		-	7	3	6				
-	5		-	5		~	-	~	5	5		~	~	~	~	~	-	~	~	5	r
~	7		-	7		-	5	-	-	y	-	7	~	-	~	~	1	~	~	~	~2
-	4	1	-	7	-	~	-	-	-	7	• •	2	~	h	• ~	~	-	2	~	-	-
~ · ·	3	6	5	3	6	~	5	-	-	3	6	~	-	-	-	3	6				
-	5			5		-	-	~		5		~	2	5	~	-	~	-	~	-	~
-	5		-	5		2	-	1	7	5	-	~	-	~	-	-	2	~	-	~	n
-	4	-	-	4	-	-	-	-	5	4	1	-	2	-	5		2	-	~	~	7
~	5		-	5		n	-	-	-	5		~	~	2	-	-	2	-	-	1	~
~	5	6	~	5	-6	-	I		2	5	-6	~	-	-	-	~	-	~	5	6	~
~	-3	-	-	3	-	5	5	-	-	3	~	-	-	~	-	3	~	-	~	~	~
ż	13	-	3	13		5		1	3	13	-	3	<i>c.3</i>	6	~	10	L.		5	6	2

(2)



Cultivation Where Situated. No. Description. Owner. Occupier, Land. Acres. betham 23 Henry Soill So Still Sbut 24 Edwar Hailey & Hailey 25 John Dennid J. Dennid 26 Ad Simme S. Jimme 27 desdail 28 Rd Griffin A. Griffin 29 George Holfe G. Rolfe Hami 30 John Johnd 30 31 Tatt 6 Callaghan 9.6 Callaghan 14 32 The Faithome J. Faithome Heat 33 Ja! Potter J. Potter 11 34 Tho Humaford J. Humaford 35 L. Boucke L. Boucke 11 Carried over to fol 18 44 906

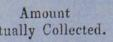





ending, October 14th, 1862.

			Arrears.	4		al Amou Collect		Ex	cused.		Un	occupie	d.	Unc	ollected	1.	Actu
£ s. d.	£ s.	d. £	s,	d.	£	s.	d.	£	s.	d.	£	s.	d.	£	5.	d.	£
- 5-	- 5	~	-	-	~	5		4	~	~	~	-	'n	-	~	~	~
~ 56	- 3	-6 -		-	~	5	6	-	-	-	~	-	~		1	-	-
- 5 -	- 5		-	~	5	5		-	~	~	2	S	~	~	n	~,	~
- 36	~ ;;	36 -	-	-	~	3	6	~	n	и	n	n	~	n	~	7	5
- 6 -	- 6			-	-	6	-	~	~	~	-	~	-	-	-	-	~
	- 7	- 6 -	5	-	7	~	6	n	5	-	n	<b>.</b>	~		2	~	-
- 5 -	- 5		-	-	-	5		~	~	-	~	1	~	~	2	~	-
- 15 -	and and and				•			*									
1 17 4	212	24 ~	5	1	2	12	4	~	~	~	-	-	~	-	3	-	$\sim$
	- 7	. 6 -		-	~	y	6	-	2	2	-	-	-	-	5	~	~
- 26	- 2	6 -	-	-	~	2	6	-	1	~	~	2	6	-	.2	~	-
- 6 -	- 6		-	-	5	6		~	-	~	-	-	-	~	-	-	-
- 6 -	- 8		-	-	-	P	3	~	~	5	~	~	~	-	-	-	~
- 4 6																	-
5 18 4		Caller and the second												~			e

(3/




Remarks.



Cultivation Where Situated. Description. No. Occupier. Owner. Land. Acres. betham J. Humpors Hout 36 37 Ad Betteron A. Getteron 38 J. M. Donald J. M. Donald 39 Ja Collent J. Collins 40 George Stebbings G. Stebbings 41 George Were J. Murray 42 Hob! Meadows R. Meadows 43 John Lowe F. Stelly 11 44 Tho Marland I. Marland 45 Tho bochane & bochane Farm 24 " 46 Hell Willow to & Sambook Hout 47 Jon Harmer W. Robrer H& Jaac Hickon & D. Sayor N 49 Q. Harding H. Feers 11 barned over to fol 18 24

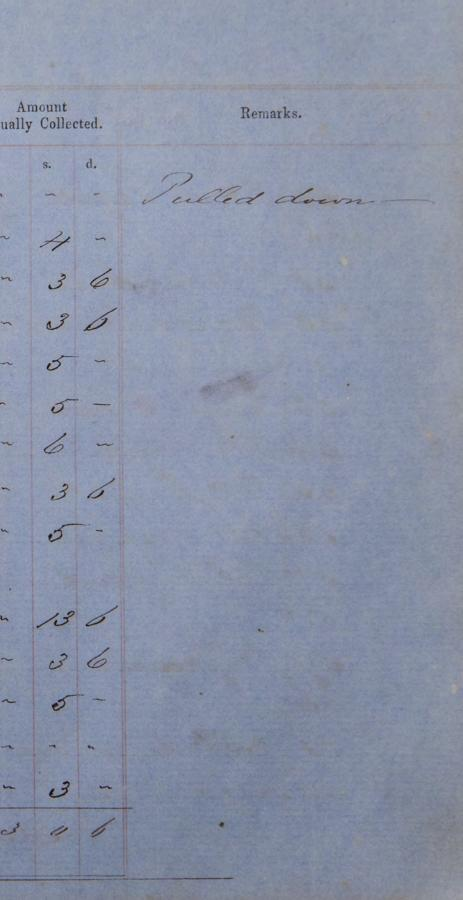
ELTHAM ROAD



### ending, October 14th, 1862.


						Aı	rears.			l Amou Collect		Exc	cused.		Unc	occupied	Ι.	Unc	ollected		Actua
£	s.	d.	£	s.	d.	£	s,	d,	£	s.	d.	£	ş	d. ,	£	S.	d.	£	ş.	d.	£
~	3	-	-	3	-	-	-	~	~	3	~	-	-		~	3			-	~	~
-	4	~	~	4	-	-	-	-	-	4	~	~	-	2	~	n	-	~	~	. 5	n
2	3	6	-	3	6	2	-	-	~	3	6	~	-	-	. ~	2	2	~	~	2	n
5	3	6	-	3	6	~	-	-	-	3	6	~	~	-	~	~	~	r	~	n	~
-	5	-	-	5		-	-	-	-	5		~	~	~	r	-	2	~	2	~	-
2	5		-	5	-	~	-	-	-	5	- ~	~	~	~	~	~	~	~	n	5	5
2	6	1	1	6	-	-	-	-	-	6	1	n	~	n	~	~		r	~	-	n
5	3	6	5	3	6	~	-	-	-	3	6	• ~	n	-	n	~		~	~	n	
-	5		-	5		S	5		-	5		-	5	2	5	3	5	~	5	~	n
5	12	5		120																	
-	1	6		13	6	5	-	-	-	13	6	*	2	2	-	-	5	-	-	5	h
-	3	6	-	3	6	~	-	-	-	3	6	~	-	1	-	~		-	-	~	~
-	5		-	5		1 -	1				A COMPANY OF THE OWNER	~			~			-		~	~
~	3	. 5	-	3	-	-	5	-	-	3	-	-	-		-	3	~	~		-	7
5	3	-	-	3	-	-	-	-	-	3	-	n	-		-	-	-	-	-	-	-
3	6	6	3	6	6	Contra Contra									-			-	-	5	c
	Car Maria	C. C. C.					AURA			1	BI-SINT-SIN			a land a she		- aller					

(4)



Cultivation Where Situated. No. Occupier. Owner. Description. Land. Acres. 50 / V Q. Leyor H. Frank Farm W. betham 57 J. S. bocknill J. S. bocknill Hout " 52 Henry Head Iby Head Farm 14 53 Hery - Chad B. Chad " Sbut 54 mm Freyer Im Phillips 55 Jom Elliot Im Elliot 56 abr Jarlos a. dan los 11 Do Ja. beford. 570 11 Wellard. 59 - Greenwood Greendow · loole 61 Rob! anthong 62 Alefred Ring a. Sting " bassied over to fol 18 11 --20

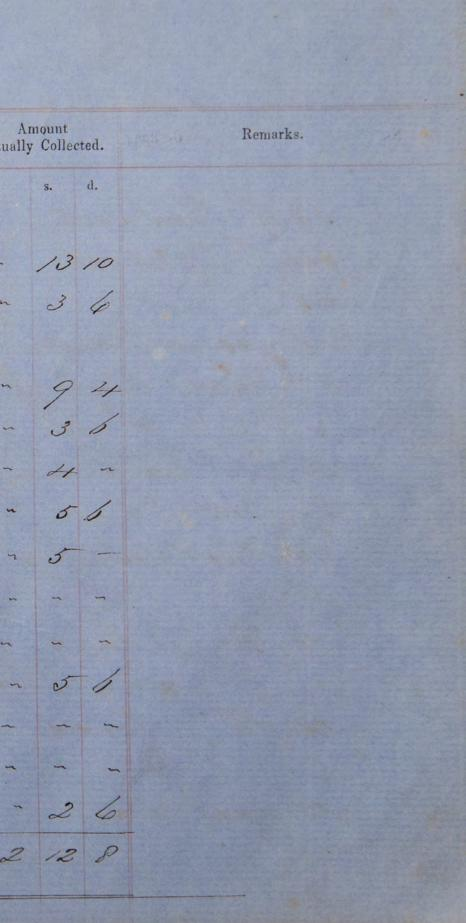
ELTHAM ROAL



ending, October 14th, 1862.


							Aı	rrears.		Tota to be	l Amou Collect	unt ted.	Exc	eused.		Unc	occupied	1.	Unc	ollected		Actu
	£	s.	d.	£	s.	d.	£	s,	d,	£	s.	d.	£	s.	d.	£	ş.	d.	£	s.	d.	£
	1 1	3 10	- 10	-	13	10	-		-	r	13	10		2	~	r		4	ы	2		~
-	-	3	16232	-	3	,	-	-	-	-	3		~	2	~	n	~	n	n	~	~	n
	~	7																				
-	-	2	4	~	9	4	-	-	-	5	9	4	~	~	7	n	~	2	~	~	n	2
	n	3	6	~	3	6	~	5	1		3	6	~	~	~	-	~	<i>‡</i> 7	-	~	-	-
	5	4	1	-	4		-	3	-	~	4	-	-	~ .	5	~	r	~	~	~	n	-
	2.	5	6	-	5	-6	-	-	-	-	5	-6	-	~	-	~	L	-	~	-	~	
	5	5		-	5		~	-	-	-	5		5	2	~	5	~	-	-	5.	~	
	~	H		-	4	-	~	-	2	-	4	-	-	-	~	-	4		-	-	-	
	~	4	-	-	4	-	-	2	-	-	4	-	~	~	~	"	4		-	-	}	2
	-	5	- 6	4	5	-6	-	-	-		5	-6	2	~	-	5	~	-	~	~	~	
	5	3	6	-	3	6	1	3	5	-	3	6	~			~					~	-
	~	3	6	-	3	6	u	-	-	-	3	6	~	~	-	~	3	6	-	~	-	-
1	2	2	6	-	2	6	-	-	-		2	6	~	5	-	~	-	5	~	~		
-			S			-S				3					-	-	18	1		5	. 5	~
-		1		14-14-14-14-14-14-14-14-14-14-14-14-14-1						The second second							0	1	- Aller Constant			

(5)



Cultivation Land. Where Situated. No. Occupier. Owner. Description. Acres. 63 G. Butwell R. Ferry Hout betham 64 J: m. Coll J: me boll 65 Gathenbon 66 George Genton G. Benton 67 Fuch? booker R. booker Farm Garra 9 68 mrs Buchanan mrs Buchanan House IV. betham 69 mi Lane mi Lane Farm Gana 70 Tho. Sweener J. Sweener 16 71 Henry Inch Ho. G. Jones 72 86. G. Jones 70 Tho! Wall I. Wall Ibert Carried over to fol 18 Setham 38

### ELTHAM ROAD



d DISTRICT.

.

ending, October 14th, 1862.

		-18-5					r A:	rrears.		Tota to be	l Amou Collect	int ted.	Exc	used.		Uno	ccupied	-	Unc	llected		Actu
	£	s.	d.	£	<b>S</b> .	d.	£	S.	d,	£	s.	d.	£	s.	d.	£	s.	d.	£	S.	d.	£
	-	2	6		2	6	~	-	-	~	2	6	-		5	~	ч	-	~	2	~	
	-	2	6	-	2	6	~	-	-	-	2	6	~ ~	2	5	n	~	1	n	r	2	
		2	6	~	2	6	~	-	5	-	2	6	-	~	5	~	2	6	5	n	2	2
	-	5	- 5	-	5		7	7	-	~	5		~.	~	-	~	-	-	~ .	~	~	• •
	~	4	6																			
	2	3	*	-	7	6	-	-	-	-	7	6	5	2	~	-	~	~	-	-	-	
	~	5.		-	5	1	-	-	-	~	8	1	~	2	7	~	~	n -	r	n	~	-
	-	4	/	~	4	1	-	9	1	-	13	2	~	2	5	~	5	3	~	2	~	
	•• ~	8	-					-														
	-	16	10	1	4	10	5.	-	-	1	4	10	~	~	-	r	-	-	-	5	2	
	~	3																				
	4 -	1	5		4	5		-	-	-	4	5	- ~		1	5	. 5	2	-	5		1
	-	3	6																	1		
	-	1	11	5	5	- 5		5	-	-	5	- 5	. 5	~		~		1	-	-	-	
	7	5			5	+ -	-	-	-	-	5	- 5	· ~	-	~	~	-	1	~	-	-	
	3	11	9	3	11	9	-	9	1	4	0	10	~	1	-		2	6	n	2	~	C
1	-					-									1		-	in				
				and the second se																		

(6.)

Amount ctually Collected.

s. d.

26

26

6

n

5

8

~

~

132

1 4 10

4 5

5 5

0.

3 18 4

Remarks.

Cultivation Description. Where Situated. No. Occupier. Owner. Land. Acres, 74 Joseph Bush J. Burns Hout betham 75 Patt barncan P. barncan " yo Tho watter J. hatte my for farrold hon farrold 78 a. W. Smith a. W. Smith -19 1: boleman J: Coleman " So G. Staylock G. Staylock " 81 Hogert f. Gardner " 82 Do " 83 J. Gardner Do Store th 84 David B. G. Wallis Shop 85 hom Johns Do So John Teaston J: Teaston Jamery & 87 B. C. Wallis B. C. Wallis Hotel 88 John Harper a. authong barried over to fol 18



Pasture Land.	Unalienated Pasture Land.	Estimated Annual Value of Buildings.	Rate,
Acres.	Acres,	£	0
. ~	~	S	6
2	5	6	060
~	~ .	10	06
~	-	18	06
~	~	14	6
-	-	10	6
-	-	12	6.6
-	-	10	6
~ .	5	11	9.0
~	-	50	6.6
~		10	6
~	-	12	6.
~	-	90	0,00,00
~	~	125	6
~	-	125	6
~	-	511	-
		F	

### A DISTRICT.

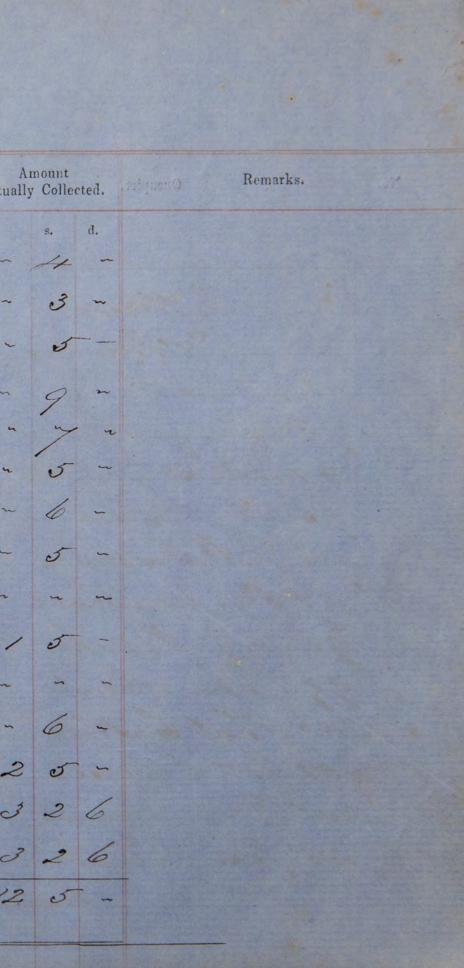
1

and a

ending, October 14th, 1862.


					(*1)200 (P. I. 9)4	ALC: NOT THE REAL PROPERTY OF	rears.		Tota to be	l Amou Collect	nt ed.	en 13 Exc	uséd.			occupied		Unco	ollected		Actua
£	s.	d.	£	s.	d.	£	s.	Ad.	£	la S.	d.	£	s.	d.	£	s.	d.	£	s.	d.	£
ż	4	-	-	4	~	-	-	J	-	4	5	r	~	٦	~*	-	~	n	~	~	~
-	3	-	~	3	. 5	7	-	5	~	3	-	-	-	~	-		~	~	~	~	-
-	5		-	5		5	-	• •	1	5		n	-	2	•~	2	2	~	~	~	~
-	9	~	-	9	-	-	-	-	-	9	-	~ .	~	h	-	5	2	-	-	-	2
-	7	-	-	7	2	-	-	-	2	7	~	~	2	2	~	~	2	~	~	~	4
~	5	- 1	~	5		27	1	-		5		~	• ~	~	-	in	*	r.,	~	-	r
	6	-	-	6	-	-	1		-	6	~	2	~	2	2	5	۶ .	-	r	~	~
~	5		-	5		5	7	7	~	5	-	5	5	-	and a		5	~	5	-	-
~	5	6	-	5	6	2	1	-	~	5	6	-	5	~	~	5	6	-	5	~	~
/	5	-	1	5		~	~	-	1	5	-	~	5	2	-		*	~	-	-	-
~	3	- ~	-	5		-	1	-	-	5		~	2	5	~	5	- ~	~	-	-	-
-	6	-	-	6	-		-	J	~	6	-	n	-		-	-	-	~	2	2	~
2	5	- 5	2	5	~	~	-	-	2	5		~	~	-	-	-	-	-	-	~	۲.
3	2	6	3	2	6	~	-	~.	3	2	6	~	5	3	-	2	-	-	1	1	c
3	2	6			6	2	-	-	3	2	6	~	i	2	-		3	-	-	J	C
12	15	-6	12	13	-6	~	1	-	12	15	-6	~	-	1	-	10	6	-	-	1	12

(7)



Cultivation No. Where Situated. Occupier. Owner. Description. Land. Acres. 29 a. amstrong a anthong Grewery betham go f: Lettlewood Vergo Thop gi Win M. Murray 92 Jeaac Heill J. Holl 93 Henry Dendy H. Dendy Mill 94 Walter Weppell Do Thop 95 Ho. Spicel H. Spicer Hut 96 Tatt Sureney J. Humiford " 97 b. J. Wingrove bl. Wingrove Bt. Cottage 11 98 D. G. Clark D.G. Clark bottage 99 John Hood J. Hood 100 The battin J. Catter Hut 101 hom brogres In beogree 102 mm f: Jaylor h. J. Jaylor 103 John Sobister 1. Sobister barried over to fol 18





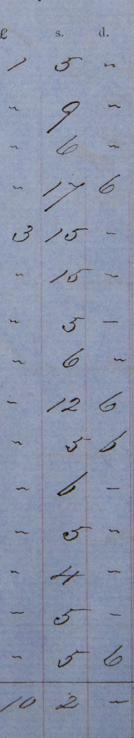
ending, October 14th, 1862.

						A	rrears.			l Amou Collect		Exc	cused.		Uno	ccupied	1.	Unc	ollected	ι.	Act
£	s.	d.	£	s.	d.	£	s.	d.	£	s.	d.	£	s.	d.	£	s.	d.	£	s.	d.	£
/	5	- ~	1	5		r	2	-	/	5	-	-	~	-	-	~	7	r	~	2	
-	9	~	2	9	-	~	-	-	~	9	5	-	-	2	-	~	~	~	2	~	
~	6	2	~	6	7	~	r	~	~	6	-	2	2	~	~	5	~	n	~	~	
~	17	6	2	17	. 6	2	1	-	-	17	6	5	2	~	~	2	~	-	~	-	
3	13	- 5	3	18			5	7	3	15	- 5	r	1	5	r	~		~	~	~	
2	15		~	15		n	2	5	5	15		٣	~	~	-	n	-	~	r	n	
~	5		5	5	+ ~	5	-		2	5		~	2	n	~	5	n	~	1	~	-
2	6	2	5	6	5	2	1	2	-	6	-	h	1	1	-	-	~		~	-	
2	12	6	5	12	6	~	1	-		12	6	1	~	-	~	-	ч	1	1	-	
2	5	-6	~	5	-6	4	5	ſ	-	5	-6	-	~	-	-	~	-	~	-	~	
~	6	4	-	6	·	5	1	-	Ъ	6	2	~	2	2	~	1	~	2	~	-	
~	5		-	5		1	-	1		5	- ~	٢	-	~.	~	1	-	~	-	-	
~	4	5	2	4	-	-	-	- I	1	4	-	~	~	5	-	~	5	-	-	5	
-	5		3	5		-	-	1	-	5		~	5	1	2	1	1	-	7	-	
~	5	-6	-	5	6	2	۰,	7	1	5	6	-	2	2	-	2	2	5		1	
10	2	5	10	2	-	-	-		10	2	~	in	-	~	-	-	2	-	-	-	/

(8)


Amount ctually Collected.

Remarks.



Cultivation Land. Description. Where Situated. No. Occupier. Owner. Acres. 104 Ra Warren He Stooke Farm N. betham 34 105 J. 6'Brien J. 6'Brien Hut " " 106 R. V J. Steer & How Fiam Ciamon 6! 25 107 F. Brewin 108 John Rorman J. Rorman W. betham 109 Ewen bameron & Cameron 20 110 Rd Rodda . n. Rodda 11 " 111 Donald Cameron D. Cameron 23 11 Carried over to fol 18 128

### ELTHAM ROAD



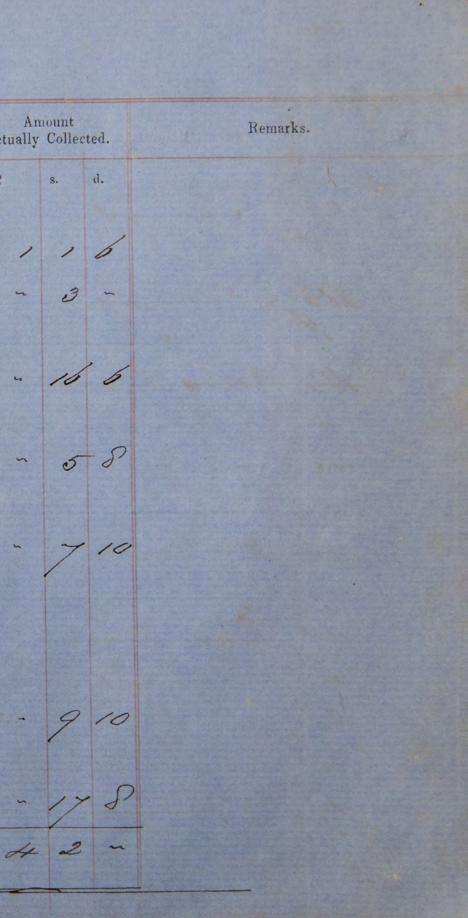
.

1

ending, October 14th, 1862.

	and a					Ar	rears.		Total to be	Amou Collect	nt ed.	Excu	used.		Uno	ccupied.		Unco	ollected.		Actu
£	s.	d.	£	s.	d.	£	s. ·	d.	£	s.	d.	£	s.	d.	£	8.	d.	£	s.	d.	£
5	17	-																			
~	4	6	1	/	6	~	2	5	/	1	6	r	~	-		~	2	n	~	1	
~	3	7	-	3	~	~	2	2	-	3	~	'n	~	~	-	~	~	~	5	~	
~	12	6							•												
~	4	-	~	16	6	-	5	-	L	16	6	~	-	-	-	~	5		ч	2	
~	3	6																			
-	2	2	4	5	-5	2	ъ	-	-	5	-8	~	2	5	n	-	2	~	~	~	
-	4	-																	-		
~	3	10	5	7	10	~	-	5	-	7	10	~	-	~	~	2	2	~	5	5	
~	10	-		-					-						1						
~	1	3	-	11	3	-	5	-		11	3	~	~	-	-	4	2	2	11	3	
~	5	- 6											1								
5	4	4		3	10	5	5	1	-	9	10	. ~	. 5	-	~	~	5	-	2	1	
-	11	6		-				13.5													
-	6	2	2	17	8	n	2	-	-	17	- 2	5	~	-	-	1	1		-	T	
4	13	3	4	13	3	~	1	5	10000000	13		r	-	~	~	~	-	ч	11	3	0
1 million																AL AND A			•		

(9)



Cultivation Where Situated. Description. No. Occupier. Qwner. Land. Acres. 112 J. Mays J. Mays Saim W. Setham D 113 Ja! Andrew f. Donaldton " Mangawo Germ 30 114 andrew Host a. Donaldson 30 a. Rost 115 11 2 " 116 Jon Price 11 5 11 John Barr J. Ball 50 1, 118 " F. Rogerbon 30 11 11 119 I & G. Frence Tom Lewit " Carried over to fol 18 155

### ELTHAM ROAD

asture Land.	Unalienated Pasture Land.	Estimated Annual Value of Buildings.	Rate,
Acres,	Acres.	£	
ILCI CHY	-	-	6
			0,
22	-	~ ~	1/2
			10,
-	2	~	6
130	~	-	1/2
2	~	-	10
76	~	~	?/2
/		State State	10,
-	-		0
5	~	-	1/2
5	~	- 22	16
10	-	-	2.12
~	-	-	6
			0/
30		~	12
-	-	~	6
50	~	~	2./2
80	n	2	12
			/
403	~		-
	1 Startes and a start	A State of the second	and the second second

L

ending, October 14th, 1862.

	4.081					AI	rrears.		Tota to be	l Amou Collect	int ted.	Exc	used.		Uno	occupied	Ι.	Unc	ollected	Ι.	Ac
£	S.	d.	£	8.	d.	£	s.	d.	£	s.	d.	£	<b>S</b> .	d.	£	s.	d.	L	s.	d.	£
~	4	- 11	~	4	11	1	5	-	~	4	11	~	-	-	n	5	2	1	2	,	
~	15		-	4						4											
	5	5	/	0	5		5	1	1	0	5		2	5	5	5	1	2	~	1	
-	15	- 2							- 4 -												
~	3	2	~	18	2	5	2	1	7	18	2	r	5	2	~	5	Ŀ	~	2	~	
-	1	-																			
~	-	3	-	1	3	~	5	-		/	3	2	~	~	~	3	1	~	5	-	
2 5	, h	6 5	5	2		5	1	-	5	2	11	~	5	2	~	5	1	-	5	1	
	5	0		×	11		and a second			~											
	/	3	/	6	3	\$	-	5	1	6	3		5	2	. 5		~	1	5	5	
5	15																				
-	2	/	~	17	4	5	5	-	-	17	-/	5	2	-	. 5.		2	~		1	
~	3	4	-	3	4	~	~	5	~	- CF	4	-	5.	~	~	-	1	r	1	-	
4	14	4	* 4	14	4	-	2	-	4	14	4	-	-		-	-	-	-	-	-	
	and the				1			all starth					-	-	-		+		-	and the second	

(10)

Remarks.

Cultivation Where Situated. No. Description. Owner. Occupier. Land. Acres. 120 And Harkness a. Harkness Farm Stargar G? Garra Flats " Hangardt Grow 121 John Jardine J: Jardine 32 122 Joseph Steventon J. Stevendon 45 123 " Tho! Hall 124 ales ! Thomson a Thomson P 125 E. H. Cameron fa! Thombon 10 126 h. 13. Burnley Burnley 127 J Hu. Scott J. Walters 37 Carried over to fol 18 149




	at an is to be the		
Pasture Land.	Unalienated Pasture Land.	Estimated Annual Value of Buildings.	Rate.
Acres.	Acres.	£	10,
160	-	and - Contra	1/2
397	-	~	1 ?/2
	~	-	6
138	• • ~	-	1/2
~ .	2	-	10
30	~	-	2/2
~	~	-	6
63	5	-	?!
~	~	-	6
148	~	-	0/2
-	-	~	6
68	~	~	?/z
312	~	-	1 1/2
-	-	-	6
112	-	-	%
1436	-	+	~
And the state			
and a second	and the second se	and the second se	the second se

ending, October 14th, 1862.

						Aı	rrears.		Tota to be	l Amou Collect	int ted.	Exc	used.		Unc	occupied	1.	Unc	ollected		Act
£	s.	d.	£	s.	d.	£	S,	d,	£	· s.	d.	£	ş.	d.	£	ş.	d.	£	s.	d.	£
5 - 2	16	6	/	3	6	-	-	-	1	3	6		2	2	2	•		~	7	2	
-	16	5																			
~	5	-9	/	1	9	~		-	1	1	9	-	-	1		-	-	-	-	~	
1	2	6													•						
		at the second	1	3	9	~	2	~	1	3	.9	~	-	~	-		1	~	-	~	
~	8	6																			
-	2	8	4	11	2	1	-	-	-	11	2	-	-	-	-	-		-	-	~	
-	4	~																			
-	6	2	n	10	2	~	-	5	-	10	2	2	1	5	5	5	-	~	-	-	
~	5	5																			
	2	10	~	7	10	-	-	-	-	7	10	-	1	2	2	*	-	-	-	-	
	13	-	n	13	1	2	L	-	-	13	-	-	-	~	~	~	~	2	13	-	
A State of the second	18									-											
-			1	12000	12 and 1		1 martin	- Contraction			in the second		CHINAS STATES	-	~	5	-	-		1+	
6	14	4	. /	14	4	-	-	-	6	14	4	~ ~	~	2	2	1	3	×	13	-	

(11)



Cultivation Where Situated. No. Description. Occupier. Qwner. Land. Acres, 128 Walter Wippell W. Wippell Farm Slangar Go? 28 129 Edw? Bunker & Bunker 130 J. aunstrong J. aunstrong • // 131 hom Bell Som Bell 26 11 132 W & J. Sadleis Tho Bell 11 35 11 133 ales Donaldson a. Donaldson 11 134 John Bell J. Bell 25 11 Carried over to fol 18 garea Flat 188

(12

ELTHAM ROAD

Pasture Land.	Unalienated Pasture Land.	Estimated Annual Value of Buildings.	Rate,
Acres,	Acres.	£	
~	~	-	6
A CALL STREET,			0
50	~	-	1/2
5	~	-	10
	Contraction of the		0,
63	-	~	1/2
_	-	n	10.
			.0,
240	~		1/2
_	-	-	10
		1-201	10,
30	~	-	1/2
	-	-	10
-			0
119	~	-	1/2
-		~	17
		and the second s	Pr,
447			1/2
/			10
~			6
135	-	~	1/2
677	~	5	1.
1561	~	-	-
	A STATE OF STATE		and the second second
	1 States and a state of the states of the st		


9

ending, October 14th, 1862.

. d. £
1 5
~ ~
~ ~
/

(12/

0




Assessment for the Year Unalienated Annual Value Cultivation Rate. Pasture Land. Where Situated. Pasture Land Description, No. Occupier. Owner. of Buildings. Acres. Acres. Acres, 06 135 Cha! Deaper a. Donaldon Farm Stangange? 20 80 10 6 136 R. Lowman A. Roll Hbut 137 Johnston Halker Johnston Halker Farm 10 " 00 " 29 -308 " Garra Plats 218 138 Henry Hunt to I. Haley " Diamon beack 10 150 15 " Station " - 6.780 Do 139 E. H. Cameron Hotel Stangar Ge? 6 100 6 140 f: Williams f: Welliams Hout " 141 E.H. Cameron Store " 20 6 30 00 142 Emile Hude 6. Hude " W. " 30 0 143 J. C. Stnell J. C. Smell " Lucenttown 6 • ... 60 06 144 R. Smith R. Smith Butch slop . ~ -30 11 Carried over to fol 19 59 756 6.780 280

- And

ending, October 14th, 1862.

and the second sec																			
Aug.				Ar	rrears.		Tota to be	al Amou Collect	int ted.	Exc	used.		Uno	ccupied		Uncç	ollected.		Actı
£ s. d.	£	s.	d.	£	S.	d.	£	s.	d.	£	s.	d.	£	s.	d.	£	s.	d.	£
- 10 -	2	13	1.	-	-	-	-	13	4	~	5	ъ	ч	S	2	n	۲	2	~
- 34	-	13			-	-	-	5		-	2	-	~	-	2	~		~	-
- 14 6																			
- 12 10																	E		
- 91	1	16	5		-		1	16	5	~ ~	2	-	~	-	7	7	2	~	
- 5 -	-																		
- 6 3					4														
3 10 7	4	/	10	2	-	-	4	/	10	~	5	2	~.	~	~		5		-
2 10 -	2	10		-	-	~	2	10	-		ч	n	Z	10	-	and the second	-	5	
- 10 -		10	1	-	-	-	-	10		~	2	4	ч	the	5	~	K	~	
- 15	-	15		-	-	-	-	15		n	~	5	~	15	- 1	n		~	-
- 15 -	-	15		. ~	-	1	-	15		~	5	1	-	-	-	5	3	-	
1 10 -	/	10	L.	-	-	-	1	10	-	-	-	~	-	-	1	-	-	-	
- 15 -	-	15		-	-	-	-	15			~	2	7	~	-	-	~ .	-	
13 11 7	/3	11	7	-	1	-	13	11	7	* n	~	-	3	5	-	-	10	-	1
						-						1	-						

(13)




Estimated Unalienated Annual Value Rate. Cultivation Pasture Land. Where Situated. Pasture Land. Description, Land. of Buildings. Owner, No. Occupier. £ Acres. Acres. 0 Acres, 145 h. H. Garmer F. Hewith Hortel Queenthown 146 ". Phillips Store " 150 6 6 15 00000 15 147 Ja! Murphy J. Murphy bothage 20 Cameron Cameron Butch shop 100 149 Hy. Jabelberg Ho. Sabelberg austy mochine 20 40 Store & Do 150 De 000 157 Tho! Downward & bolbeck bottage 15 20 152 Tho Going J. young Bakery 06 30 153 Edm? buckton 6. buckton Beevery 1. 6 154 Rickard Ho Rickards Ho custy machine 10 " 100 00 155 John Thotton for Thotton Hore 20 0,000 Q. moore 15 156 20 157 Jost bandwell J. bandwell " 00 Imithe Gully 40 158 J. Holland J. Holland " 159 Cha! Hert Cha Hourt n 40 Carned over to fol 19 640

ELTHAM ROAD

ending, October 14th, 1862.

atril		Arrears.	Total Amount to be Collected.	Excused.	Unoccupied.	Uncollected.	Actua
£ s. d.	£ s. d.	£ s, d.	£ s. d.	£ s d.	£ s. d.	£ s. d.	£
3 15 -	3 15 -		3 15 -				e
- 76	- 76		- 76	~ ~ ~	- 7 5	~ ~ ~	~
- 76	- 76		- 76	n		~ ~ ~	5
- 10 -	- 10 -		- 10 -	~ ~ ~	~ 10 ~	~ ~ ~	n
2 10 -	2 10 -		2 10 -	* * *			à
1	1		1		5 5 5	~ ~ ~	
~ 76	- 76		- 76	* * *	~ 76		-
- 10 -	- 10 -		- 10 -				-
- 15 -	- 15 -		- 15 -				-
2 10 -	2 10 -	5	2 10 -				d
- 10 -	- 10 -		- 10 -				-
- 76			- 76		- 76		-
10 -	- 10 -		- 10 -	~ ~ ~			
1	/		1				
1	1		1				
16	16	(h	16		1 1.2 15		1.

(14/



Cultivation Where Situated. Description. Occupier. Owner. Land. No. Acres, 160 Jal Mr. Therbon J. M. Therbon Farm Gaua Flats 5 Station 161 Jon Richolson W. Richolson Farmi 15 Station Farm Daby 20 1/2 Station 113 W. Herbert for Herbert harn Gana Flats 10 164 J. H. Petty J. H. Petty Hout 165 Bell Ber! Bell Ber! Farm 16 Station 11 barried over to fol 19 66

(10)

### ELTHAM ROAD


	Elsin and all a		the state of the
Pasture Land.	Unalienated Pasture Land.	Estimated Annual Value of Buildings.	Rate.
Acres.	Acres.	£	26
1.226	-	-	?/2
-	7.600	-	0/5
	-	-	10
4.000	-	-	1/2
-	5.000	-	10/0
-	-	-	6
620	-	-	?/2
-	16.000	-	2/5
-	-	-	1%.
194		-	1/2
-	-	10	6
5	-	-	60
1248	~	-	1/2
-	12.000	, ~	10
7.288	40.600	10	-
			8

ending, October 14th, 1862.

Unoccupied.	Uncollected.	Actua
£ s. d.	£ s. d.	£
	~ ~ ~ ~	0
		1.
~ ~ ~		11.
		-
5	~ ~ ~ ~ ~	<
		3

.

(15)



1161 Cultivation Where Situated. Description. Occupier. Owner, Land. No. 166 Tho! amstrong J. anstrong Farm Garra Flats 10 167 Jon Little Jon Little 169 John Williambon J. Willow 169 Ja! Williambon J. Houtchindon 2 170 Tom Ellis Som Ellis 171 Tho! Walters J. Walters 16 172 margaret Scott In Scott 173 Ja! Walters J. Walters 11 15 174 John Donaldton J: Donaldton 175 Edw? Evant & Evant 0 48 bassied over to folig

ELTHAM ROAD

		A REAL PROPERTY AND A VIEW		
	Pasture Land.	Unalienated Pasture Land.	Estimated Annual Value of Buildings.	Rate.
	Acres.	Acres.	£	•
1	ALICA.			10
			The States	6
	110	~	~	· /2
				?/
	/33		-	12
	392	~	-	1/2
	-/			10,
	-			6
	-340		_	1/2
	349			10,
	200	-	-	1/2
	~ ~ ~ ~			10,
	-	-	-	6
				01
	64	-	~	/2
				10,
	102	-	-	1/2
				10,
	-		-	6
				0
	284	-	-	/2
				1.
	3024	-	-	/2
			A State of the	13,
	-	-	-	6
		E The Section		2/
	150	-		/2
A COLORADO	2096	ã.	-	-
		And the second se	and the second second	

ending, October 14th, 1862.

- 255 - 54				A	rrears.			al Amor e Collec		Ex	cused.		Un	occupie	d.	Un	collecte	d.	Actu
£ s. d. - 5 -	£	S.	d,	£	s,	d.	£	ş.	d.	£	s.	d.	£	8.	d.	£	s.	d.	£
- 47	-	9	7	2		1	1	9	7	- 11	۶.	-	-	5	-	5		~	2
- 56	-	5	6	2		5	-	5	-6	~	2	~	~	-	1	1	2	2	
. 16 4	-	16	4	-	-	1 .	,	16	4	~	*	2	~	2	1	~	-	1	~
- / -	-																		
- 14 6	~	15	6	-	-	,	L	15	-6	~	2	2	5	~	-	2	2	~	~
- 88	5	8	P	-	-	-	~	8	D	*	2	~	۲	~	5	-	5	1	
- 5 -																			
- 2 8	L	10	S	-	1	-	-	10	P	-	2	~	~	.1	2	5	7	~	-
- 4 3	r	4	3	-	-	-	-	4	3	~	1		-	-	5	-	1	~	~
- 76																			
- 11 10	-	19	4	-	-	-	~	19	4	5	-	~	-	1	-	-	-	-	-
- 12 8	-	12	P	2		-	4	12	S	~		-	-	1	-	-	-	~	-
- 26																			
- 6 3	-	8	9	-	1	-	-	8	9	2	1	3	5	~	1	-	2	5	
511 3	5	11	3	-	5	-	5	11	3	5	~	~	~	-	2		-		c
								-											

(16)

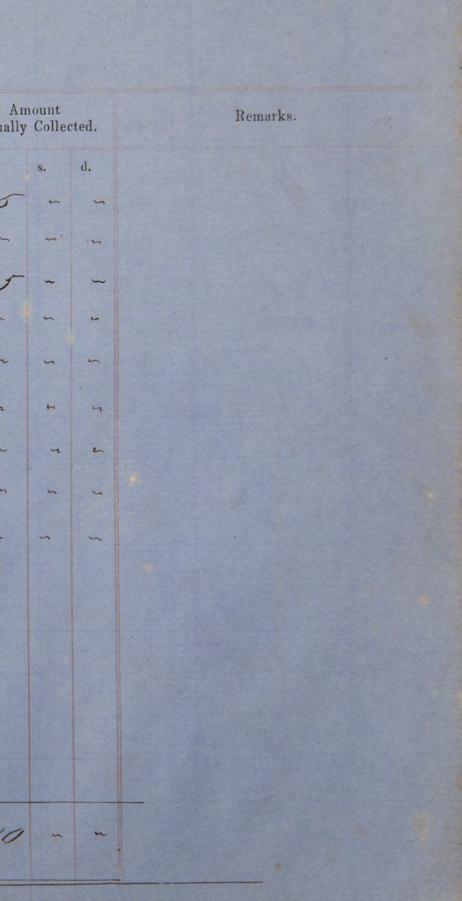
Amount tually Collected. Remarks. s. d. 97 36 156 5.8 108 4 3 194 12 8 89 5113

Assessment for the Year Estimated Unalienated Cultivation Annual Value Rate. Pasture Land. Description. Where Situated. Owner. No. Occupier. Pasture Land. Land. of Buildings. Acres. £ Acres. 176 John Wilson Atation Station Imas Hill 177 alpes Watton a Watton Land Gausa Flats 9.000 278 Station Diamon beak 178 meles South. 9.000 -Searlow Searbon Land W. betham 158 179 -180 G. Q. Dourlegot G. Q. Hourlegot 158 11 11 11 ~ Dailing Dailing 158 " " 5 " 181 Belcher Belcher " 158 " 182 " Station Diamond ble 5.760 103 Emfassold Hut Betham 184 3 Carried over to fol 19 910 24.900 5

ending, October 14th, 1862.

	AL A					Ar	rears.			l Amou Collect		Exc	used.		Uno	occupied	a.	Unce	ollected	ι.	A Actual
£	s.	d.	£.	s.	d,	£	s,	d.	£	s.	d.	£	s.	d.	£	ş.	d.	£	s,	d.	£
0	-	-	5	-	-	-	-	-	5	-	-	~	1	5	~	2	~	~	5	~	5
-	11	7	5	11	7	2	-	,	~	11	~	~	5	1	~	2	~	r	11	7	~
5	-	-	5		-	-	-	-	5		1	~	~	~ `	-	-	~	-	-	~	J
5	6	4	~	6	7	1	12	11	/	19	6	2	5	~	-	~	~	1	19	6	n
-	6	7	1-	6	7	-	6	7	~	13	2	~	-	~	~	~	~	~	13	2	~
-	6	7	1	6	7	1	12	11	1	19	6	ч	~	2	~	~	~	1	19	6	r
~	6	7	r	6	7	1	12	11	1	19	6	~	2	5	5	~	-	1	19	6	~
3	- "	-	3	-	-	3	-	-	6	5	-	-	~	1	~	-	7	6	n	~	2
	2	6	~	2	6	-	5	-	-	.2	6	~	5	*	~	2	1	n	n	~	~
15	- 0	5	15	-0	5	- 8	5	-4	23	5	9	~	5	-	2	2	5	13	3	3	10

(17)



Cultivation No. Where Situated. Occupier, Owner. Description. Land. · Tunnary Acres, Brought over from Folio 1 367 2 3 44 .. " 11 24 4 11 11 20 5 11 " " 6 38 " " 11 11 " 11 11 S " " " 128 9 " 11 11 " 10 155 " 11 11 11 11 149 " 11 11 " 12 188 " 11 11 " Carried over to fol 19. 1113

(12/

ELTHAM ROAD

Pasture Land.Unalienated Pasture Land.Estimated Annual Value of Buildings.Rate.Acres. $A$ $A$ $A$ 1.296 $     gob$ $  g$		and the second second				
$\begin{array}{cccccccccccccccccccccccccccccccccccc$	Pasture Land.		Annual Value	Rate.		
- $        -$	Acres.	Acres.	£			
- $        -$						
- $        -$	1.296	-	-	-		
317 - 89 - 152 - 571 - 571 - 571 - 404 - 131 - 404 - 131 - 1436	-		146	-		
317 - 89 - 152 - 571 - 571 - 571 - 404 - 131 - 404 - 131 - 1436	906	~	114	-		
$   \frac{162}{162} - 57 - 57 - 571 - 5$	36	-	106	-		
571 - 404 - 131 - 6 - 403 - 6 - 1436 1.561		-	89	-		
131 - 404 - 131 - 6 - 1403 1.436 1.561	152	-	57	-		
131 ~ 6 ~ 403 ~ ~ ~ ~ ~ ~ 1.436 ~ ~ ~ ~ ~ ~ 1.561 ~ ~ ~ ~ ~			571	~		
403			404	5		
1.436 1.561	131	2	6	-		
1.561	403	~		-		
	1.436	~	-	-		
7.238 - 1.430 -	1.561	2	5	-		
7.238 - 1.430 -						
	7.238	~	1.430			

64

ending, October 14th, 1862.

	1673					Å	rrears.			l Amou Collec		Exc	cused.		Un	occupie	1.	Unc	collected	1.	A1 Actually	nount y Collec	cted.
£	s.	d.	£	s.	d.	£	s.	d.	£	s.	d.		s.	d.	£	s.	d.	£	s.	d.	. L	s.	d.
												ev p		m	all	-							
11	17	5	11	14	5		1	*	11	17	5		9	2		~	L	n	n		11	D	3
	1		3	1		-	-	-	3	13	-	~	3	6	~	10	-	~	5	6	2	14	-
	18						-	Ŧ	5	18	4	~	5	~	-	2	6	~	5	~	5	15	10
3	6	6	3	6	6										ч						3	0	6
			3						3				n		-	18	6	r	~	-	2	12	8
and the second second	1		3	Sector Sector Sector			9				10	2	-	-	~	2	6	n	-	~	3	18	4
and the second		-	12		-				12	15	- 6	-	-	~	~	10	1	~	-	~	12	5	-
ALC: NO			10			2	-	-	10			2	~	2	'n	~	-	~	2-	1	10	2	2
and the second second			4			-	-	-	4	13	3	м	5	2	~	~	n	'n	11	3	di.	2	~
			4			-	-	L	4	14	4		~	2	~	~	~	~	~	-	H	14	4
6	14	4	6	14	.4	~	-	5	8	14	4	7	'n	~	n	~	-	n	13	5	6	1	4
7	19	/	7	19	/	L	-	,	4	19	1	-	71	n	2	ï	~	~~~~~~~~~~~~~~~~~~~~~~~~~~~~~~~~~~~~~~~	5	~	~	19	1
-	-		/	-					-														
78	13	2	78	13	2	2	12	~	79	5	-9	. ~	12	8	2	10	*	1	9	9	y'4	13	4
		/					1	/ /								-			1		1		

(10)

Amount ually Collected.

Remarks.

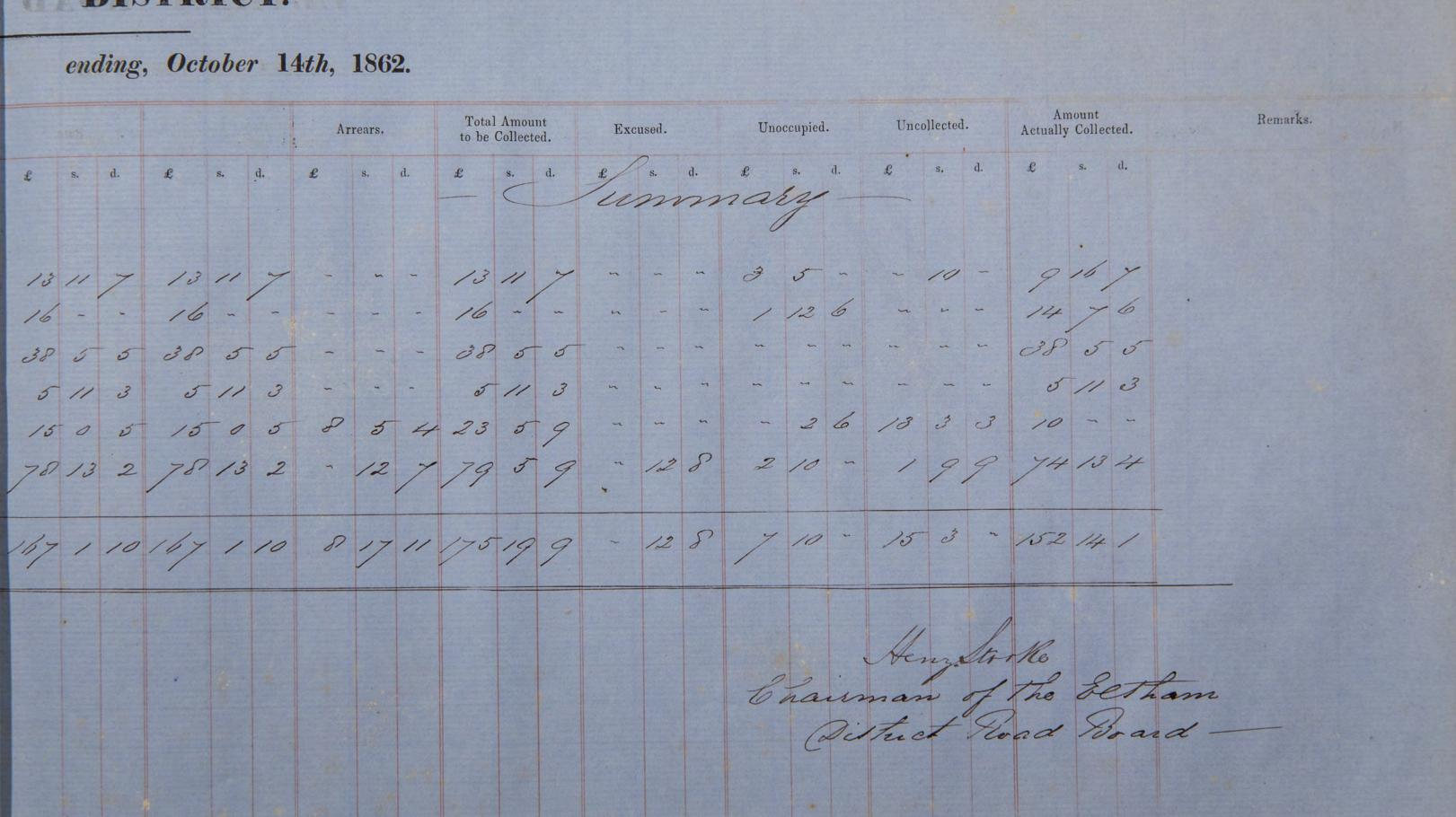
Cultivation No. Description, Occupier. Owner. Where Situated. Land. Sumaly Acres, Brought over from dolio 13 59 14 66 48 15 " 11 " 11 .. 16 " " 11 " 17 " 18 11 11 11 1.113 11 1.280

(19)



and the second s	Pasture Land.	Unalienated Pasture Land.	Estimated Annual Value of Buildings.	Rate.			
	Acres.	Acres.	£	-			
	756	6.780	280	-			
		1. Jan 196	640	-			
	7.2880	40.880	10	-			
	2.0.96						
	910.	24.960	5	-			
and the second s	7.238	-	1.430				
			Real Providence				
1 /	18.288	72 428	2.365				
				and a figure			

### \* DISTRICT.



(19)

