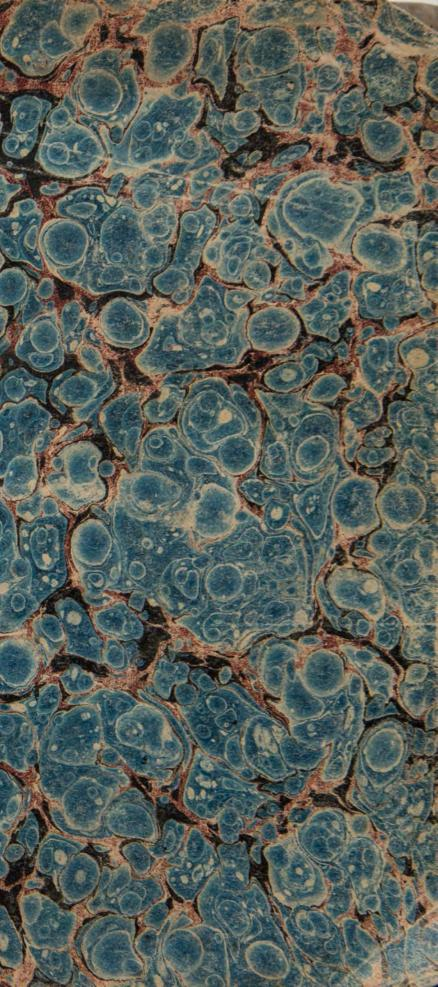
ELTHAN ROAD DISTRICT.

ASSESSMENT For the Year ending Oct. 14th, 1863.



C.B. DEMAINE, PRINTER, PRINTER

RATE OF ASSESSMENT AS FOLLOWS:Cultivation Land6d. per Acre.Pasture Land $\frac{1}{2}$ d. per Acre.Unalienated Pasture Land $\frac{1}{8}$ d. per Acre.Estimated Annual Value of Buildings, 6d. in the Pound.



Assessment for the Year

Cultivation Pasture Where Situated. Description. Occupier. No. Owner. Land. Acres Acres. 1 Rolt mundy J- Forter Farm lower Plenty 80 2 Tho mundy " 3 Henry Stooke Ho. Stooke Galla 26 " John Sting Hy Swanton Swanton 21 26 5 f. Deoron f. Berrow " Lower Shinky 40 32 6 J: ashmead. H. martin 20 y Som West Som West Carried over to fol 18 275 134

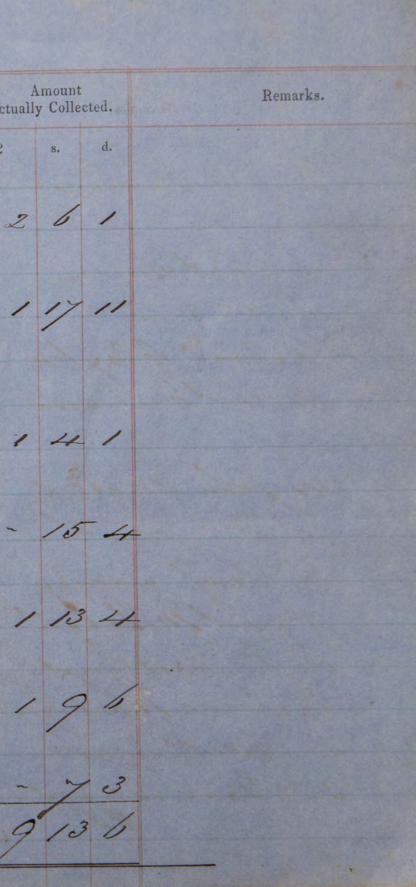
LTHAM ROAD

| Land. | Unalienated Pasture Land. | Estimated Annual Value of Buildings. | Rate. |
|-------|------------------------------|--|-------|
| | Acres. | L | 10 |
| | - | ~ | 6 |
| 6 | - | 22 - 24 | C./2 |
| | | - | 06 |
| 0 | - | | 1/2 |
| | - | ~ . | 2 |
| 6 | ~ | - | ~ |
| 0 | - | | 12 |
| | - | - | 06 |
| -/ | ~ | - | 2/2 |
| | 5 | - | 6 |
| 0 | - | 5 | 2% |
| | - | - | 0,0 |
| 5 | - | - | ?!. |
| | - | - | 000 |
| . ~ | - | | 2/2 |
| 23 | | | |
| | | | |

ending, October 14th, 1863.

| | | | | | | Ar | rears. | | Total to be | Amou Collect | nt ed. | Ex | cused. | | Uno | ccupied | L | Uno | collected | 1. | Actu |
|--------|--------|------|-----|----|-----|----|--------|----|----------------|-----------------|-----------|----|--------|----|-----|---------|----|-----|-----------|----|------|
| £ 2 | | d. | £ | s. | d. | £ | s. | d. | £ | g. | d. | £ | 5. | d. | £ | s. | d. | £ | s. | d. | £ |
| | 6 | / | 2 | 6 | 1 | - | - | - | 2 | 6 | / | | ~ | - | 2 | - | - | ~ | - | ~ | × |
| 1 | 15 | | • | | | | | | | | | | | | | | | | | | |
| | 2 | 11 | / | 17 | 11 | 4 | 3 | | 1 | 17 | 11 | ۳ | * | 7 | 2 | | 2 | - | - | ~ | Í |
| - | 13 | - 11 | | | | | | | | | | | | | | | | | | | |
| - | 2 8 | 49 | / | 4 | . / | - | - | - | / | 4 | 1 | - | ~ | 5 | 5 | 5 | 1 | - | • ~ | 3 | |
| | 13 | - | | | | | | | 1.765 | | | | | | | | | | | | |
| | 2 | 4 | - | 10 | -4 | - | 7 | 1 | - | 15 | -4 | - | - | - | - | | - | - | 5 | - | - |
| 1 | - | 1 | | | | | | | | | | - | - | | - | 5 | - | - | ~ | - | |
| - | 13 | 1 | | 13 | 4 | - | - | | - | 13 | 4 | | | | | | | | | | |
| - | 19 | 6 | . / | 9 | 6 | | 5 | | 1 | 9 | 6 | | 5 | 1 | - | ~ | 1 | - | 1 | 1 | |
| - | 6 | 6 | | | | | | | | | | 10 | 13 | | | | | | - | | |
| 1 | - | 9 | - | 7 | - 3 | - | - | - | - | 7 | 3 | - | ~ | - | - | - | - | ~ | ~ | ~ | |
| 9 | 13 | 6 | 9 | 13 | 6 | - | - | 5 | 9 | 10 | 6 | - | - | - | - | - | - | - | - | - | / |

(1)



Cultivation Where Situated. Pasture Description. No. Occupier. Owner. Land. Acre Acres. Sethan 8 J. E. Falkinet F. E. Falscines Farm 10 9 to ha! Juter bha! Luter ellot the 10 Wm West G. Fletchet Hout 11 abel blayton a. Clayton 12 Tho Williams J. Williams 20 13 14 John Moeris J: mouris " 15 Um Slatton Um Station 16 Jam! Dagley J. Dagley 17 Tho mitchell fal Suith 18 J. Hawtings J. Mawlings 19 Saac macklyn J. Macklyn 20 Edw? Locke & Locke 21 Jaac Driggs J. Driggs Carried over to fol 18 10 0

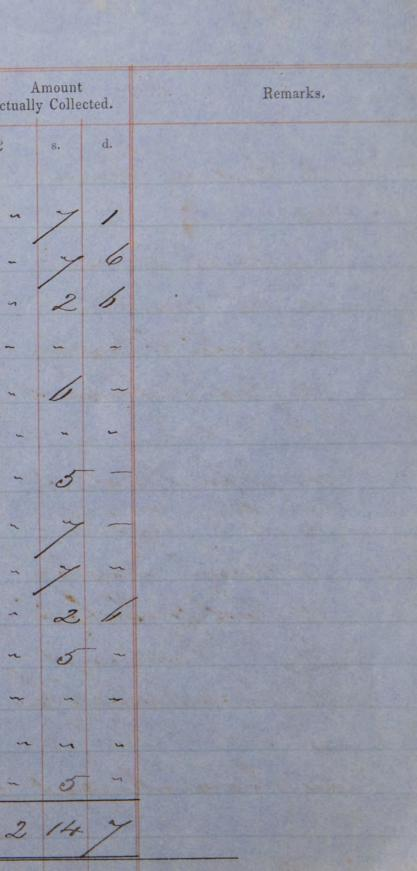
12

| Land. | Unalienated Pasture Land. | Estimated Annual Value of Buildings. | Rate. |
|-------|------------------------------|--|-----------|
| s. | Acres. | £ | 0 |
| | - | - | 6 |
| 50 | - | | 10/2 |
| ~ | | 15 | 6 |
| ~ | | 5 | 96 |
| - | - | Y | 6 |
| - | - | 12 | 6 |
| - | - | 7 | 0 |
| - | - | 10 | 6 |
| - | ~ | 14 | 06 |
| - | - | 144 | 6 |
| ~ | | 5 | 6 |
| | - | 10 | ? |
| - | ~ | 10 | 9,0,0,0,0 |
| - | - | P | 6 |
| - | - | 10 | 6 |
| 0 | - | 127 | |
| | | | |

ending, October 14th, 1863.

| | | | | | | | | | NO SUL | | a pression | 12-12-12-14 | | 1000 10 10 10 10 10 10 10 10 10 10 10 10 | Sumal 2 | | | 17 | | | | |
|--|---|---|----------------------------|---|--------------|----------|--|---------------|-----------|----------------|-----------------|-------------|------------------|--|------------|---|---------|--------------|------------|-----------|---------------|----------|
| | | ale | | | | | Ar | rears. | | Total to be | Amou Collect | nt ed. | Ex | cused. | | Uno | ccupied | | Unc | collected | | Act |
| | £ | S . | d. | £ | 5. | · d. | £ | s. | d. | £ | s. | d. | £ | s. | d. | £ | s. | d. | £ | s. | d. | £ |
| | - | 5 | | | | | | | | | | | | | | | | 2 | - | - | - | |
| | - | 2 | / | ~ | 7 | / | - | - | 5 | ~ / | 7 | / | ~ | - | ~ | 5 | 2 | | | | | |
| | ~ | 7 | 6 | | 7 | 6 | 4 | - | 2 | - | 7 | 6 | ~ | ~ | - | ~ | ~ | * | ~ . | - | - | - |
| | - | 2 | 6 | - | 2 | 6 | 2 | - | - | ~ | 2 | 6 | ~ | ~ | - | ~ | - | 1 | - | - | 2 | - |
| | - | 2 | 6 | | 3 | 6 | - | 1 | - | - | 3 | 6 | ~ | 3 | 6 | ~ | | 2 | t. | - | - | - |
| and the second se | - | 6 | - | ~ | 6 | - | - | - | - | - | 6 | - | 2 | ~ | 2 | ~ | ~ | | - | - | ~ | - |
| | - | 3 | 6 | | 3 | 6 | ~ | 5 | 1 | ~ | 3 | 6 | T | - | - | | 3 | 1 | ~ | - | - | |
| No. of the other states of | - | 5 | | - | 5 | 5 | - | - | | - | 5 | | ~ | n | ~ | ~ | 1 | 3 | - | - | - | |
| | - | | ~ | - | 7 | | - | | - | | 7 | - | ~ | 1 | L | 5 | 7 | 1 | - | 5 | | |
| | - | 14 | - | - | 14 | - | - | - | 1 - | - | | - | - | | - | - | - | 1 | - | - | - | - |
| | - | 2 | 6 | ~ | 2 | 6 | - | - | - | - | 2 | 6 | 5 | - | | ~ | 1 | 1 | - | 1 | 2 | - |
| | ~ | 5 | + | - | 5 | | - | - | - | - | 5 | | - | 5 | | - | - | | 5 | - | - | - |
| | ~ | 5 | | - | 5 | 1 | - | 1 | - | - | 5 | | - | 5 | - | - | 5 | | - | | - | - |
| | | 4 | *** | 1 | 4 | 1 | 5 | - | - | | de | | ~ | - | - | ~ | - | - | - | H | | |
| | | 5 | - 5 | - | 5 | + - | - | - | - | - | 5 | | ~ | - | - | n | - | - | * ~.* | - | - | - |
| and the second | 3 | 10 | 7 | 3 | 10 | 7 | - | - | - | 3 | 10 | ~ | ~ | 3 | 6 | | S | 1 | ~ | H | ů, | - |
| | | | 1. No. of Concession, Name | | No. 10 Store | ASSESSOR | A MARINE SAN | Concession of | 10002-120 | A STREET | - | 1220 | NUMBER OF STREET | STRAID STOR | 16. 728.00 | 100000000000000000000000000000000000000 | 12222 | Local Design | LASS PRIME | | 1 Contraction | A Second |

(2)



(3/

| Land. Pasture Land. o | Estimated Annual Value of Buildings. | Rate. |
|--|--|------------------------|
| Annos | | and the second and the |
| | £ | |
| 22 Warren heal W. heal Hout Stham | 11 | .6 |
| 23 b. E. Sambook " | 6 | 06 |
| 24 Hillow Qo " | 7 | 6 |
| 25 Henry Hill Hy Hill " | 10 | 6 |
| 26 Edw. Bailey & Bailey " " | 11 | 6 |
| 27 John Dennes J. Dennes " | 10 | 06 |
| 28 Red Find R. Simmed " | 7 | 6 |
| 29 Hy Fiddall | 12 | 26 |
| 30 Ragriffin R. Geiffin | 15 | 6 |
| 31 enge Racht J. Johns | 10 | 26 |
| 32 John Johns Sam S., 25 | - | 26 |
| " " " " 900 ~ | - | 1/2 |
| 33 Pat 6 Callaghan P. 6 Callaghan " 14 - | ~ | 10 |
| 33 Tat 6 ballagton P. 6 ballagton " 14 ~ ~ | ~ | 01. |
| | 5- | 10 |
| D 4110 | | |
| Carried over to fol 18 39 911 - | | |

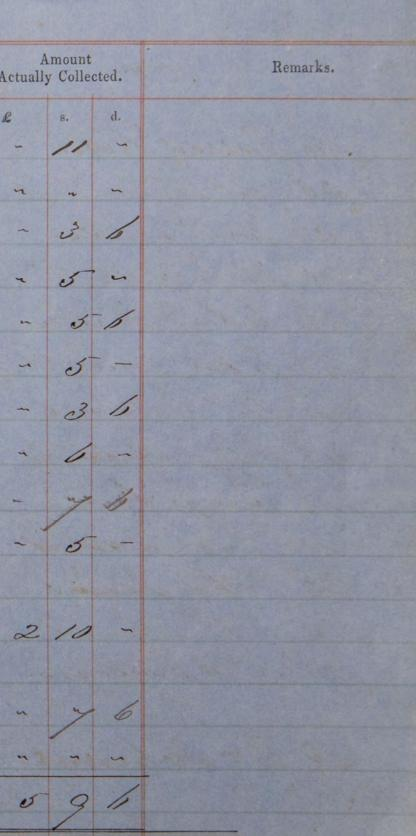
ELTHAM ROAD

ending, October 14th, 1863.

| 1000 | | | | | Contraction of the | | | | | 1 | 1.51 3 3 3 3 | NG Yallin | | | 201 10 20 | | 21822-01 | 1999-19 | | | | |
|------|-----|----|-----|---|--------------------|------------------------|----|--------|----|------------------|-------------------|-------------|----|--------|-----------|-----|----------|---------|-------|----------|----|----|
| | | | | anna an anna an an an an an an an an an | | legenage) I segunda | Ar | rears. | | • Total to be | l Amou Collect | int ted. | Ex | cused. | | Uno | ccupied | 1 | , Unc | ollected | 1. | Ac |
| | £ | 8. | d. | £ | 8. | đ. | £ | s. | d. | £ | 5. | d. | £ | s. | d. | £ | s. | d. | £ | s. | d. | £ |
| | ~ | 5 | 6 | ~ | 5 | 6 | - | 3 | T | - | K | 0 | ~ | ~ | 1 | . ~ | ~ | - | ~ | - | ~ | |
| | ~ | 3 | 2 | - | 3 | - | - | | - | - | 3 | - | - | ~ | ~ | ~ | 3 | - | | ~ | - | - |
| | - | 3 | 6 | - | 3 | 6 | ~ | - | ~ | - | 3 | 6 | ~ | 5 | r | ~ | ~ | ~ | . ~ | - | - | |
| | - | 5 | | - | 5 | | - | - | - | ~ | 5 | | м | - | - | - | ~ | - | ~ | | - | |
| | ~ | 5 | - 6 | - | 5 | - 6 | - | | - | - | 5 | -6 | - | - | - | ~ | 2 | 1 | - | - | 7 | |
| 1 | ~ | 5 | - | - | 5 | | - | - | 1 | - | 5 | | - | - | u | u | | ~ | ~ | L | - | |
| | | 3 | 6 | ~ | 3 | 6 | - | - | - | - | 3 | 6 | ~ | - | ~ | 4 | - | - | - | - | - | |
| | | 6 | - | - | 6 | | - | - | - | | 6 | 5 | - | - | 5 | | - | 1 | - | - | 1 | |
| | . ~ | 7 | 6 | ~ | 4 | 6 | ~ | - | 12 | - | 2 | 6 | | ~ | 1 | - | | - | - | - | - | |
| | ~ | 5 | - 3 | ~ | 5 | | 5 | ~ | - | - | 5 | | - | - | J | ~ | - | I | ~ | 5 | - | |
| | 2 | 12 | 6 | | | | | | | | | | | | | | | | | | | |
| | / | 17 | 6 | 2 | 10 | - | - | - | - | 2 | 10 | - | - | - | - | ~ | - | 1 | ~ | - | - | |
| | 5 | 4 | • • | | | | | | | | | | | | | | | | | | | |
| | ~ | | 6 | 5 | 7 | 6 | - | | - | - | | 6 | | 2 | | - | ~ | - | - | ~ | - | |
| | - | 2 | 6 | 5 | 2 | 6 | - | | - | | 2 | 6 | ч | 5 | - | ~ | 2 | 6 | | - | - | |
| | 5 | 1 | 1 | 5 | - 0 | 6 | ~ | 5 | -6 | 5 | 15 | | ~ | ~ | | - | 5 | -6 | - | | - | |
| - | | 1 | | | | - | | | | | 1 | - | | | | | | 100 | | - | | |

r

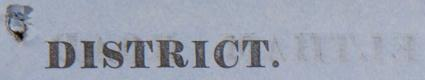
(3/



(4)

Cultivation Pasture Where Situated. Description. Land. No. Owner. Occupier. Acr Acres. 35 James Potter J. Potter Hout betham 36 Tho! Humaford J. Humaford 37 L. Bourke L. Bourke Hose 38 W.a. Taga J. Humpord 39 Rd Bettilow R. Settidon Hout 40 J. M. Donald J. M. Donald 41 Ja! Collins J. Collins 42 George Hebbing G. Hebbing 43 George Wens f. Murray " 44 M. Meadow I. Meadows " 45 John Lows & Stelly 46 J. marland J. marland 4 Tho bochsans Lochan Farm 10, A 48 W. Harmer W. Robier Sout trarried over to fol 18 19 de


| Land. | Unalienated Pasture Land. | Estimated Annual Value of Buildings. | Rate. |
|-------|------------------------------|--|-------|
| s. | Acres. | £ | 2 |
| - | - | 12 | 6 |
| - | - | 16 | |
| - | - | 9 | * |
| - | - | 25 | |
| ~ | - | P | ~ |
| - | - | 4 | - |
| - | - | 17 | ~ |
| ~ | ~ | 10 | |
| - | - | 10 | - |
| - | - | 12 | |
| - | - | 7 | - |
| - | - | 10 | - |
| ~ | ~ | - | - |
| 1 | ~ | - | 12 |
| - | - | 10 | 100 |
| -/ | - | 14.3 | |
| | | | |



(4)

ending, October 14th, 1863.

| | | | | | | | | | | | | | | | | | | the second s | | | | | |
|-----------|---|----|------|---|--------|---------|------------|-----|--------|---------|-----|-------------------|----|----|--------|---------|-----|--|----|-----|----------|----|-----|
| | | | | | | | | Ari | rears. | | | Amoun Collecte | | Ex | cused. | | Uno | ccupied | | Unc | ollected | 1. | Act |
| | £ | 8. | d. | | £ — | s. 6 | d. ~ | £ | s. | d. - | £ | s. | d. | £ | s. | d. ~ | £ | S. | d. | £ | s. | d. | £ |
| a support | - | 8 | | | - | P | • 5 | - | 5 | - | - | P | 1 | | | \$ | ~ | 2 | | | - 5 | , | |
| | - | di | 2 6 | - | - | 21 | 6 | - | - | - | - | 4 | 6 | | ~ | 2 | 2 | ~ | 2 | ~ | 2 | | |
| | ~ | 12 | 2 6 | | ~ | 12 | 6 | 5 | 5 | - | ~ | 12 | 6 | ~ | - | 2 | - | 5 | 2 | - | - | .~ | |
| | - | 4 | 2 ~ | | ~ | 4 | 1 | 5 | - | - | ~ | de | ~ | ~ | 2 | 5 | ~ | 5 | 2 | ~ | 1 | 2 | |
| 1 | - | ö | 4 | | ~ | 3 | 6 | - | - | - | - | 3 | 6 | - | ~ | 5 | - | 2 | 3 | ~ | - | 3 | |
| | - | 0 | 3 6 | | - | 3 | 6 | 5 | - | - | - | 3 | 6 | ~ | 5 | | 2 | - | 1 | ~ | - | - | |
| | - | 0 | | | - | 5 | | 5 | - | - | - | 5 | | - | | ~ | - | 5 | | | ~ | - | |
| | - | 5 | | | - | 5 | - | | - | 1 | - | 5 | - | - | | - | - | - | 1 | - | - | 2 | |
| | | 6 | - | | | 6 | - | - | - | - | - | 6 | 1 | ~ | 5 | - | 7 | - | 1 | | - | 2 | |
| | - | 3 | 6 | | - | 3 | 6 | - | 1 | ~ | * ~ | 3 | 6 | 5 | 5 | 1 | ~ | 3 | 6 | | ~ | - | - |
| | - | 0 | | | - | 5 | - | - | 1 | 1 | - | 5 | | 5 | ~ | ~ | ~ | 1 | 2 | - | - | 1 | |
| | - | 9 | 6 | - | | | | | | | | | | | | | | - | | | | | |
| | ~ | / | 9 | 2 | ~ | 11 | 3 | - | - | - | - | 11 | 3 | - | - | - | ~ | 7 | 1 | - | | ~ | - |
| a series | - | 5 | | | - | 5 | | - | - | - | - | 5 | | - | - | ~ | ~ | - | ~ | | • - | - | |
| | 4 | 2 | 2. 5 | 2 | 4 | 2 | 9 | - | 1 | 1 | 4 | 2 | 9 | - | - | - | ~ | 3 | 6 | ~ | ~ | - | |
| = | | | - | | | | a a suprim | | | | | | | | | | | | - | | | | |



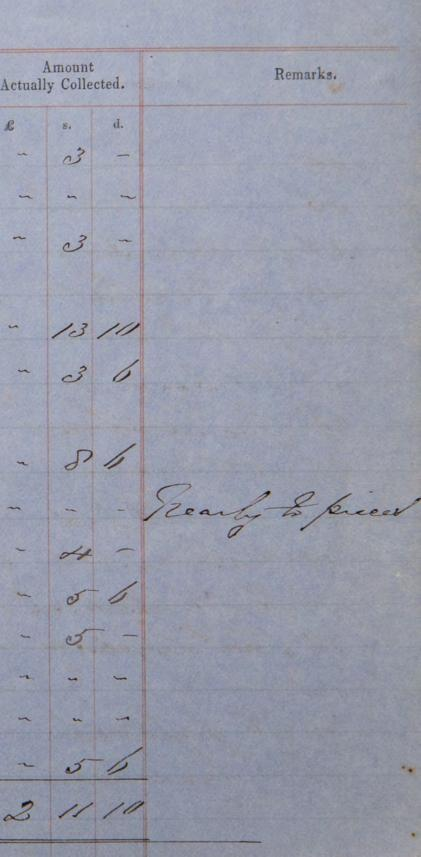
Cultivation Pasture Where Situated. Description. No. Occupier. Owner. Land. Aci Acres. 49 JAD. Keyor JAD. Seyre Sbut Betham 50 16. Seered " 51 D. Harding " 52 J. & D. Leyve Ho. Frank Farm W. 53 J. S. bockrill J. S. bockrill Sbut 54 Sbenry Sbead Sty Sbead Farm 12 55 Denj" bhad B. Chad Sbut 56 Lon Fryer Som Thilips 57 Am Riepatrick Hiepatrick He 59 abr Taylor a daylor Do 59 bo I bameron Weller 11 J. Geeenwood J. Geeenwood " "

| | | | Californit alles |
|-------|-------------------------------------|--|---------------------|
| Land. | Unalienated Pasture Land. | Estimated Annual Value of Buildings. | Rate. |
| es. | Acres. | £ | 2 |
| ~ ~ | - | 6 | 6 |
| - | • | 6 | 2 - |
| ~ | ~ | 6 | - |
| - | - | - | |
| 60 | ~ | - | ?/2 |
| - | ~ | 4 | 6 |
| | - | - | 10 m |
| -9 | - | - | 1/2 |
| | - | 4 | 2 |
| ~ | - | S | - |
| ~ | - | 11 | - |
| - | - | 10 | |
| ~ | ~ | en | |
| - | - | 8 | - |
| - | ~ | 11 | - |
| 10 | - | PS | |
| / | 1 | | |
| | the state of the same of the second | | ARE US AND A STREET |

ending, October 14th, 1863.

| | | | | | | | | | | | | | | - Louis | | | | | | | | |
|-----|---|----|-----|-------------|---------|---------|----|-------|-----|-----|-------------------|----|-----|---------|----|-----|----------|----|-----|----------|----|---|
| | | | | A loss of A | 1.100 M | (Janta | Ar | rears | 1 | | l Amou Collect | | E: | cused. | | Uno | occupied | I | Uno | collecte | d. | A |
| | £ | 6. | d. | e | S. | d. | £ | s. | đ. | £ | s. 0 | d. | £ | s. | d. | £ | S. | d. | £ | s. 5 | d. | £ |
| | - | 3 | | 1 | 3 | | - | 1 | 1 1 | - 1 | 3 3 | 1 | - | 5 3 | 5 | 1 | 3 | - | _ | - | - | |
| | - | 3 | | - | 3 | - | - | - | - | 1 | 3 | | - | u | 5 | 5 | 3 | 7 | 2 | 5 | ~ | |
| | - | 3 | - | | | | | | | | | | | | | | | | | | | |
| 1 | ~ | 10 | 10 | ~ | 13 | 10 | - | 3 | 5 | 5 | 13 | 10 | ~ | 2 | ~ | - | - | - | ~ | - | ~ | |
| New | - | 3 | 6 | - | 3 | 6 | ~ | 1 | ~ | ~ | 3 | 6 | • • | - | 3 | - | 2 | 2 | - | 5 | - | |
| | ~ | 6 | - | 1 | | | | | | 1 | | | | | | | | | | | | |
| | - | 2 | 6 | - | 8 | 6 | - | - | - | - | S | 6 | - | - | ~ | ~ | ~ | , | 5 | 7 | - | |
| | | 3 | 6 | - | 3 | 6 | 1 | - | 1 | | 3 | 6 | - | - | ~ | - | 3 | 6 | ~ | 2 | 2 | |
| | - | de | 5 | ~ | 2 | 4 | | - | - | ~ | dy. | 1 | - | ~ | - | ~ | - | - | - | - | - | |
| | - | 5 | - 6 | - | 5 | - 6 | - | - | ~ | · _ | 5 | 6 | - | | - | | 5 | - | | - | 1 | |
| | - | 5 | | - | 5 | | - | - | - | ~ | 5 | | 2 | ~ | ~ | ~ | 5 | - | - | 5 . | - | |
| | - | 4 | 5 | - | H | - | 1 | 5 | 1 | - | 4 | | - | - | • | - | 4 | 2 | - | - | - | |
| | - | 4 | 5 | - | 4 | 5 | - | 5 | | - | de | - | n | A | - | - | - | 1 | | - | - | |
| | - | 5 | - 6 | 5 | 5 | 6 | - | - | - | ~ | 5 | 6 | ч | - | ~ | - | - | - | ~ | - | 5 | |
| | 3 | - | 41- | 3 | 6 | 4 | - | - | - | 3 | 6 | H | 5 | 4 | - | ~ | 10 | 6 | - | | | 0 |
| | | | - | | + | | | | | | - | | | | | | | | | | | - |

(5/



Cultivation Pasture Description. Where Situated. No. Occupier. Owner. Land. Acr Acres. betham ? Stoole Sbut 12 63 14 Alfred Sting a. Sting A. Yerry 65 G. Dutevell 66 f. m. Coll J. m. Coll . S. attendoro 68 G. Benton G. Benton 69 He booker A. Cooker Varm Gaua " De 40 S. Hickoro Mr. Buchanan House S. harm 11 Henry Inch H. Inch 72 Tho Sweeney J. Sweeney 36 30 43 Ho. G. Jones H. G. Jones 10 Carried over to fol 18 55

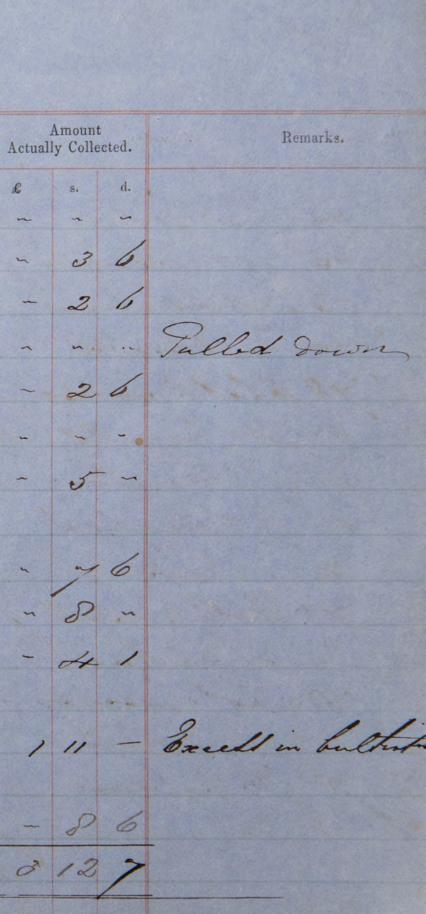
| Land. | Unalienated Pasture Land. | Estimated Annual Value of Buildings. | Rate. |
|------------------|------------------------------|--|-------|
| es. | Acres. | £ | 0 |
| | - | y | 6 |
| ~ | - | · y | 1 |
| - | - | 5 | |
| - | | 5 | - |
| - | - | 5 | |
| - | the - De | 5 | S |
| 5 | - | 10 | - |
| ~ | - | - | 5 |
| 12 | in- a | - | ?! |
| 3 | - | 16 | . 6 |
| 2 | - | - 4 | 2/2 |
| - | - 1 | - | 2 |
| P4 | | ~ | ? 2 |
| 3.0 | - | - | |
| 04 | - | - | ·/2 |
| 38 | | 60 | |
| | | | |
| The state of the | Mary Mary Street Street | Sold Same Sil | |

5

ending, October 14th, 1863.

| and a f | | Arrears. | Total Amount to be Collected: | Excused. | Unoccupied | Uncollected. | 1 |
|---------|--|----------|----------------------------------|----------|------------|--------------|---|
| £ s. d. | | £ s. d. | £ s. d. | £ s. d. | £ s. d. | & s. d. | |
| - 36 | | | - 36 | | - 3 6 | | |
| - 36 | - 36 | | - 36 | | | 1 | |
| - 26 | 26 | | - 26 | ~ ~ ~ | | | |
| - 24 | - 26 | | - 26 | | - 26 | | |
| - 26 | - 26 | | - 26 | | | ** * ** | |
| - 26 | - 26 | | - 26 | | - 26 | | |
| - 5 - | - 5 - | | - 5 - | | | ~ ~ ~ | |
| ~ 46 | - | | | | | | |
| - 3 - | - 76 | | . 76 | 1 | ~ ~ ~ ~ | 5 - 3 | |
| - P - | - 8 - | 5 - n | - 8 - | | | | |
| - + 1 | - + 1 | | - 41 | | | | |
| - 18 - | | | 195 N. | | | | |
| - 16 - | 1 14 - | | 1 14 - | - 03 - | | | |
| - 5- | | | | | | | |
| - 36 | - 86 | | - 86 | | 1 | | |
| 4 4 1 | | | 4 4 1 | - 3 | - 86 | | |
| | 11 11 11 11 11 11 11 11 11 11 11 11 11 | | | | | | |

11,



| | | | | | | | | Estimated | |
|--|---------------|--------------|-----------------|-----------------|----------------------|---------------|------------------------------|-------------------------------|-----------|
| No. | Occupier. | Owner. | Description. | Where Situated. | Cultivation Land. | Pasture Land. | Unalienated Pasture Land. | Annual Value of Buildings. | Rate. |
| | | | | 0 0 | Acres. | Acres. | Acres. | £ | 2 |
| Y4 | The Wall | J. Wall | Sbut | betham | - | ~ | | 10 | 6 |
| | Josh Burnd | | " | 1 | - | 5 | - | P | 12- |
| / // | Patt barncan | | " | 1 | ~ | - | - | 6 | - |
| | Tho Watts | | 1 | " | - | - | | 10 | 12 4 |
| 1 1 1 | Chat Frinder | | 11 | , | | - | - | o | Sun |
| and the second of the second second | Som forrold | | 2. 13th Cathage | | - | | - | 18 | |
| 50 | a. W. Smith | a. W. Smith | - + | | ~ | 5 | - | 14 | - |
| | 1- Coleman | | | | - | - 1 | - | 10 | - |
| // | G. Maylock | | | | - | - | - | 12 | - |
| | mit Hullell | | " | | - | - | | 10 | - |
| and the second state of th | D. Berham | " | " | " | ~ | | | 11 | 4 |
| 85 | + + + + · · · | S. 6. Wallis | | " | - | - | | 10 | 2 |
| 86 | Som John | " | " | " | - | - | | 12 | - |
| 87 | 1. Gardner . | J. Gardner | 11 , | " | 1- | - | - | 50 | 10-00 |
| 58 | | J. Jearlow | Janney & | " | - | - | | 90 | - |
| 1 | John Tearton | Carried over | - La fol 18 | | ~ | ~ | - | 245 | · Car and |
| | | | 1 | | | | | | |

(71

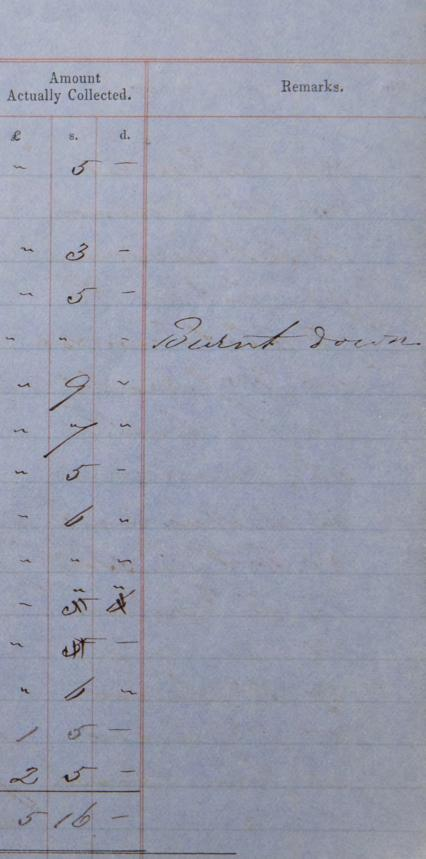
ELTHAM ROAD

4

ending, October 14th, 1863.

| | | | - | | | | | | | | | | 20 | | | | | | | | | |
|---|--|-----|--------|-----|----|----|-----|---------|----|---|---------------------|-----|-----|--------|----|----|---------|----|---------------|-----------|-----|---|
| | | | | | | | · A | rrears. | | | al Amor e Collec | | E | xcused | | Un | occupie | ed | Ur | ncollecte | ed. | A |
| £ | a la | d. | | | 8. | d. | £ | s. | d. | £ | E. | .d. | £ | s. | d. | £ | s. | d. | £ | 8. | d. | a |
| | 0 | | | | 5 | | - | - | | - | 5 | | | - | , | - | ~ | ~ | - | ~ | ~ | |
| ~ | 4 | - | | 5 | 7 | - | * | - | 5 | ~ | H | | ~ | - | ~ | - | u | 3 | | dr. | ~ | |
| - | 3 | - | 0 | | 3 | - | ~ | | - | - | 3 | - | | ц | 4 | 5 | 2 | 2 | - | 1 | ~ | |
| ~ | 5 | 7 | | - | 5 | - | - | * | - | | 5 | - | ~ | 4 | ~ | u | 5 | ~ | ~ | - | ~ | |
| ~ | 2 | 6 | - | - | 2 | 6 | - | 7 | 5 | ~ | 2 | 6 | - | 2 | - | - | 2 | 6 | - | - | - | ~ |
| - | 9 | - | | ~ | 9 | - | - | - | ~ | - | 9 | ~ | ٤. | - | ~ | 5 | - | ~ | - | ~ | - | |
| ~ | y | - | - | | 7 | - | - | - | - | - | ~ | - | ~ | 7 | 5 | ~ | 1 | 5 | ~ | 2 | 5 | |
| - | 5 | | | - 1 | 5 | | - | - | - | | 5 | | ~ | 5 | ~ | 5 | - | - | ~ | 3 | ~ | |
| ~ | 6 | - | | _ | 6 | - | - | - | | , | 6 | - | ~ | 2 | 1 | - | ~ | - | - | - | - | |
| ~ | 5 | | | | 5 | | - | - | - | - | 5 | - | - | - | z | | 5 | | - | 5 | 7 | |
| - | 5 | - 6 | - | - | 5 | 6 | - | - | | - | 5 | 6 | 'n | - | ~ | - | 5 | -/ | ~ | 1 | - | |
| n | 5 | | | ~ | 5 | - | - | 2 | - | 5 | 5 | - | - | ~ | 1 | - | 5 | 4 | ~ | - | - | |
| - | 6 | 4 | - | | 6 | ~ | ~ | - | - | - | 6 | 5 | 2 | ~ | - | ~ | - | 1 | ~ | 2 | 5 | |
| / | 5 | | 5 14 . | / | 5 | - | - | 5. | - | / | 5 | - | ~ , | - | ~ | | - | 1 | - | - | - | |
| 2 | 5 | | ~ | 2 | 5 | - | - | ~ | - | 2 | 5 | - | ~ | - | - | | 1 | - | in the second | ~ | 4 | |
| 6 | 18 | - | - | 1 | 18 | - | | - | - | 6 | 18 | + | 2 | ~ | 1 | ~ | 18 | - | n | 4 | 2 | |
| | | 4 | - | | | | | | | | | | | | | | | | | | | |

(7)



| No. | Occupier. | Owner. | Description. | Where Situated. | Cultivation Land. | Pasture Land. | Unalienated Pasture Land. | Estimated Annual Value of Buildings. | Rate. |
|--|---|----------------|--|-----------------|----------------------|---------------|------------------------------|--|-------|
| | | | | | Acres. | Acres. | Acres. | £ | · 0. |
| 20 | B. 6. Wallis | B. C. Wallis | Hotel | betham | | - | ~ | 125 | 6 |
| | AN TAX CARE LINE CONTRACTOR OF A DATA STATE | a. andiring | and the second | " | 5 | - | - | 125 | 4 |
| 20 | | / | | | ~ | - | - | 50 | - |
| 910 | 2. armstrong | • " | Brewery | | 2 | - | - | - | |
| 92 | , | " | Land | " | æ | | | ~ ~ | ~/ |
| " | " | 4 | " | 1 | - | 10 | | | 2 |
| A STATE AND A STAT | 1. Littlewood | Vergo | Shop | " | - | ~ | - | 18 | 6 |
| | | " | ALL PLACE STORES CONTRACTOR AND A STORE STORES | - | - | - | - | 10 | " |
| | Sa! Cyfoid | | Pakery | - | - | - | - | 35 | - |
| 900 | Saac Hell | | | | - | ~ | - | 150 | - |
| 960 | Henry Dendy Junge | do Dendy | M | 1 | ~ | ~ | - | 30 | _ |
| 97 | N. Wysel | W. Winsell | J. oil | " | | | And a second second | 00 | |
| · 08 | H. Thier | Ho. Specer | Sout | " | ~ | - | No | 5 | |
| | That Inoith | | | * | ~ | ~ | | 10 | - |
| 100 | ff. Wingrove | BS. Wingevoe , | St. Cottage | " | - 11 | - | in the | 25 | - |
| 1117 | D. G. Clark | D. C. Clark | Soffage. | | ~ | - | - | 11 | - |
| 100 | John Sbood. | J. Hood | " | ~ | - | - | - | 12 | - |
| 100 | 10101 0000 C | Carried over | to fol 18 | | 2 | 10 | . ~ . | 106 | |
| | | | | | | | - | | |

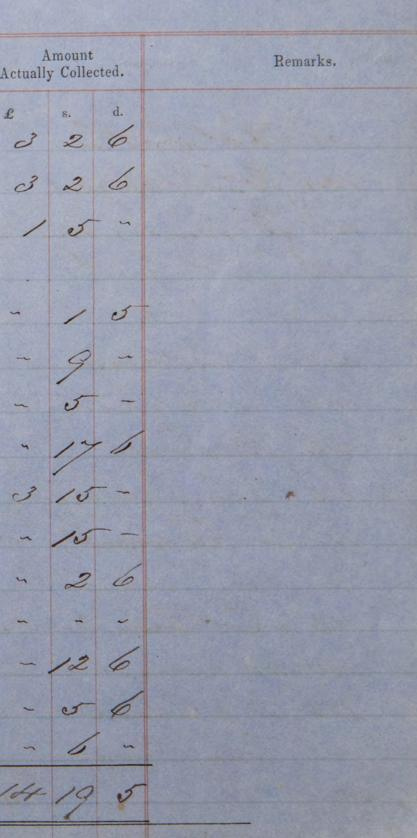
(81

ELTHAM ROAD

ending, October 14th, 1863.

| | | | | T | | | Ari | rears. | | | Amou Collect | | Ex | cused. | | Uno | ccupied | | Und | ollected | 1. | A |
|------|--------|------|----|---------------|---------|-----|-----|--------|---------|----|--------------------|----|---------------|----------------|-------------|--------------------|----------|---------|--------------|----------|----|---|
| | £ 3 | s. V | d. | e J | s. 2 | d. | £ | s. | d. _ | £ | s: 2 | d. | £ | s. | d. ~ | £ | s. | d. ~ | £ | s. | d. | £ |
| | 3 | 2 | 6 | 3 | 2 | 6 | | 2 | - | 3 | 2 | 6 | ~ | 5 | 1 | 5 | 2 | 1 | ~ | 5 | 3 | |
| | / | 5 | | 1 | 5 | 1 | ~ | 5 | 7 | / | 5 | | - | - | 5 | - | ~ | - | ~ | ~ | ~ | |
| | ~ | / | - | | | | | | | | | | | | | | | | | | | |
| | - | - | 5 | | 1 | 5 | - | - | 1 | - | 1 | 5 | | n | - | ~ | ~ | 2 | ~ | n | ~ | |
| -Lap | - | 9 | - | - | 9 | 1 | - | - | - | ~ | 9 | - | ~ | | ~ | - | 5 | - | - | - | - | |
| | ~ | 5 | - | ~ | 5 | | - | - | - | - | 5 | | - | ~ | - | n | ~ | 1 | - | - | ~ | |
| | - | 17 | -6 | ~ | 17 | . 6 | - | 5 | ~ | - | 17 | 6 | 5 | ~ | 5 | 5 | 5 | 5 | ~ | ~ | 7 | |
| | 3 | 15 | | 3 | 15 | | ~ | | - | 3 | 15 | | - | ~ | - | - | - | . 5 | ~ | - | - | |
| | - | 15 | | - | 15 | | ~ | - | - | ~ | 15 | | ~ | 2 | - | - | ~ | 1 | ~ | - | ~ | |
| | ~ | 2 | 6 | - | 2 | 6 | 5 | - | - | - | 2 | 6 | ч | - | - | - | - | - | ~ | - | - | |
| | - | 5 | | - | 5 | | ~ | - | - | - | 5 | | - | - | - | 5 | 5 | | - | - | - | |
| | - | 12 | 6 | | 12 | 6 | ~ | - | ~ | - | 12 | 6 | - | - | - | - | - | , | ~ | - | - | |
| | - | 5 | 6 | - | 5 | -6 | - | - | - | - | 5 | 6 | - | - | - | - | - | - | ~ | - | - | |
| | ~ | 6 | - | - | 6 | - | 7 | - | - | ~ | 6 | - | ~ | - | - | | - | 5 | ~ | ~ | - | |
| - | 15 | 4 | 5 | 15 | - 4 | - 5 | | + | - | 15 | 4 | 5 | | - | ~ | n | 5 | 4 | ~ | - | ~ | 1 |
| | | | | States to all | | | | 12000 | | | Contraction of the | | Constant Sold | Contraction of | STREET, SOL | Contraction of the | 1 Carlos | 1.55 | CURSES OF MA | | | |

181



14

Cultivation Where Situated. Pasture Description. No. Occupier. Owner. Land. Acre Acres. 103 Tho battin & battin Heat bethan 104 hom brogies hombrogies " St. " " 105 hr. J. Jay tre D. J. Jay tor 106 Tho! Batt J. 13att Farm 107 J. Dagley J. Dagley Land 108 Freeman Freeman . 109 St. Long W. Long 110. She Jobister !: Istites Sout R. 111 Ja Burns H. Stooke Farm 112 Fr. Steer R. Steer 33 11 113 J. Brewin J. Brewin P " " Carried over to fol 18 85 3

Assessment for the Year

| | | | States St. Call |
|-------|------------------------------|--|-------------------------|
| Land. | Unalienated Pasture Land. | Estimated Annual Value of Buildings. | Rate. |
| :S. | Acres. | £ 10 | 26 |
| 5 | · | D | ~ |
| ~ | - | S | - |
| | ~ | ~ | - |
| S | | - | 1/2 |
| 0 | ~ | ~ | - |
| 2 | ~ | - | ~ |
| 5 | - | - | - |
| - | - | 11 | 1 |
| - | | - | - |
| ,5 | | | 1/- |
| | ~ | ~ | 6 |
| 77 | u | ~ | 2. |
| 5 | ~ | - | 10 |
| 52 | ~ | - | ?! |
| 12 | | 37 | - |
| | | | |
| | | and the second second | and a set of the second |

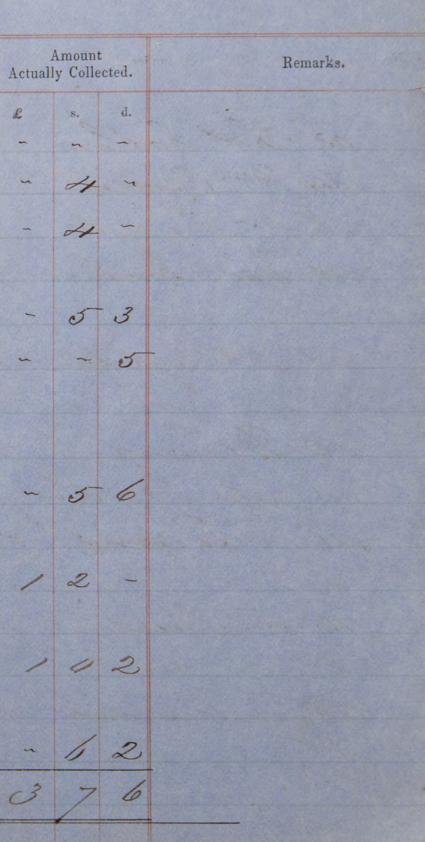
**

4

ending, October 14th, 1863.

| | | Arrears. | Total Amount to be Collected. | Excused. | Unoccupied | Uncollected. | |
|---------|---------|----------|----------------------------------|-----------|------------|--------------|-----|
| £ 8. d. | £ s. d. | £ s. d. | £ s. d. | £ s. d. | £ s. d. | £ s. d. | |
| - 5 - | - 5 - | | - 5 | n n n | - 5 - | | 1 |
| - 4 - | - 44 - | | - 24 - | | ~ ~ ~ ~ | | |
| - H - | - +1 - | | - 44 - | | | | |
| - + 6 | | | | | | | |
| 9 | - 53 | | - 53 | ~ ~ ~ | | | |
| 5 | 5 | | 5 | | | | |
| 11 | 11 | | 11 | | | 11 | |
| 7 | | | | ••• • • • | ~ ~ ~ | > | - |
| - 56 | - 56 | | - 56 | ~ ~ ~ | | | |
| - 176 | | | | | | | 100 |
| - + 6 | 12- | | 12- | | | | |
| - 11 1 | | | | | | | |
| - 38 | 102 | | 102 | 5 | ~ ~ ~ | | |
| n H n | ~ | | | | | | |
| - 22 | - 62 | | - 62 | | | | |
| 3 14 - | 3 14 - | -8.4 | 3 14 - | ~ ~ ~ | - 5 - | - 16 | |
| | | | | | | | |

(91



110

Cultivation Pasture Where Situated. No. Occupier. Description. Owner. Land. S- Qancer Jo Acr Acres. S. Sethano 114 Ivm Quew John Barres 8 116 Ewen bameron E. Cameron 20 117 Ad Ardda h. Lodda 11 118 D. Cameron D. Cameron 23 11 119 John Mays & Mays 2 11 120 Ja. Andrew J. Donaldson 28 Mangaros grow 11 10 121 Andrew Hold a. Hoss 4 11 1 Carried over to fol 18 92 Sc

Assessment for the Year

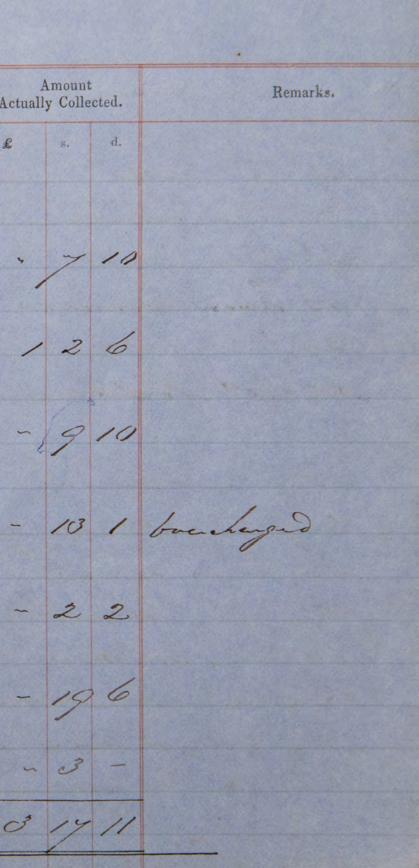
| Land. | Unalienated Pasture Land. | Estimated Annual Value of Buildings. | Rate. |
|--------|------------------------------|--|---------------------------|
| es. | Acres. | £ | 1 |
| - | | 6 | 6 |
| 5 | ~ | ~ | |
| 2 | 1 | ~ | C ! 2 |
| | | | 10 |
| 1 | | | 00 |
| 30 | ~ | ~ | k |
| - | 5 | ~ | 6 |
| | | | 01 |
| 14 | | | 10, |
| - | ~ | - | 6 |
| 19 | - | ~ ~ | 1/2 |
| _ | | _ | 6 |
| 20 | | | 0.1 |
| 28 | ~ | | 10 |
| - | 4 | - | 6 |
| 32 | in . | - | 1/ |
| | | , | 1 3 |
| | | 1 | 6 |
| | | | |
| 33 | | 12 | And and a second |
| 243103 | | | Contraction of the second |

40

ending, October 14th, 1863.

| - | | | | 1. 1. 1. 1. 1. 1. 1. 1. 1. 1. 1. 1. 1. 1 | | 1 | A CONTRACTOR | | Al and a second | Barris | | All Internet | | | | | | 1511 | | 1000 | | |
|--------------|--------|----|---------|--|---------|----|--------------|---------|-----------------|--------|-------------------|--------------|----|---------|---------|------|---------|---------|-----|------------|---------|---|
| | | | | | | | Aı | rrears. | | | l Amou Collect | | Ex | cused. | | Uno | ccupied | 1 | Uno | collecte | 1. | A |
| | £ — | 8. | d. — | £ | 3. J | d. | £ | s. | d. | £ | s. B | d. | £ | s. ~ | d. ~ | £ | S. | d. ~ | £ | s. | d. _ | £ |
| | ~ | 4 | - | | | | | | | | | | | | | | | | | | | |
| | - | 3 | 10 | - | 7 | 10 | - | 2 | - | - | 7 | 10 | - | 4 | - | ~ | ~ | ~ | - | - | - | |
| | ~ | 10 | - 3 | - | 11 | 3 | - | | 3 | , | 2 | 6 | 2 | 2 | 5 | ~ | - | 1 | 1 | - | 2 | |
| 4 | ~ | 5 | , | | 11 | 0 | | 11 | 0 | | ~ | | | | | | | | | | | |
| A CONTRACTOR | ~ | | 4 | ~ | 9 | 10 | - | - | - | ~ | 9 | 10 | 5 | - | 1 | - | ~ | - | - | - | ~ | |
| | - | 11 | 6 | | | | | | | | | | | | | | | | | | | |
| | 5 | 6 | E TRA | ~ | 17 | P | - | - | ~ | - | 17 | S | - | 4 | 1 | - | | - | - | - | • | |
| | ~ ~ | 1 | 2 | 1 | 2 | 2 | - | - | ~ | - | 2 | 2 | - | ~ | 1 | - | - | - | - | - | - | |
| | ~ | 14 | ~ ~ | | | | | | | | | | | | | | | | | | | |
| | - | 05 | -6 | 2 | 19 | 6 | - | - | - | - | 19 | 6 | ~ | ~ | 1 | - | - | - | - | - | - | |
| | ~ | c3 | - | - | 3 | - | - | - | 1 | r | 3 | - | - | 1 | | ~ | 1 | 1 | - | 1 | - | |
| | . 3 | 14 | 3 | 3 | 14 | 3 | | 11 | 3 | 4 | 5 | 6 | ~* | 4 | 7 | - | ~ | - | - | 3 | 5 | (|
| | | | - | | | | | | | | | | | | | 1000 | | | | The second | | |

(10)



(11/

| | | | | | | | | and the second | |
|-------|--|--------------|--------------|---|----------------------|-------------------|------------------------------|--|-----------------------|
| No. | Occupier. | Owner. | Description. | Where Situated. | Cultivation Land. | Pasture Land. | Unalienated Pasture Land. | Estimated Annual Value of Buildings. | Rate. |
| | | | | | Acres. | Acres. | Acres. | L | 2 |
| 199 | 1 8.11 | 2 Donaldon | harm (| Hanger Germand | 12 | ~ | - | ~ | 6 |
| 122 | a. Nost | A. Donaldon | | 1 | 5 | 94 | - | Mar - un | 1/2 |
| " | " | " | " | 1. 1. 1. 1. 1. 1. 1. 1. 1. 1. 1. 1. 1. 1 | | 1 | | | 10 |
| 123 | John Ball | J: Ball | 11 | " | 40 | ~ | - | ~ | 0 |
| | | " | " | | ~ | 120 | - | ~ | 1/2 |
| 19.11 | SA Frances | Gom Sin 1 | 4 | " | ~ | 80 | - 10 | - | - |
| 12.4 | I Hg. Freyer and Barkness | 1 Sh h | | | 4 | - | ч | ~ | 6 |
| 123 | and Hartcheld | le dannes | * | | / | 1/1 | ~ | | ? |
| " | 1 | " | " | " | | 1111 | | The second | 1 |
| 11 | " | 1 | " | Garra Flats | - | 397 | - | - | - |
| 126 | It. landing | S. la Dine | " | Garra Flats Langaros Ge? | 20 | - | - | - | 6 |
| 120 | John fardine | | 3 | 1 . | - | 150 | - | - | ?/~ |
| " | 0.1 11 , | 1.24. 1. | - | | 27 | | - | - | 10 |
| | Jost Heventon | | " | | 2 | | | | ? |
| | " | | 4 | " | THE REAL | 128 | ~ | ~ | 12 |
| 128 | aler? Thomson | a. Thomson | " | " | 20 | ~ | · ~ | ~ | 6 |
| | | | | " | | 136 | ~ . | ~ | 1/2 |
| 124 | James" & Burnier | 3. B. Burnla | Land | 4 | - | 312 | n | ~ | - |
| 129 | org reaching | Course | 8 6 1 8 | | | | - 25- 40 | and the second sec | |
| | A A A A A A A A A A A A A A A A A A A | fame over | 100000 | Carlo and a second s | | | | | |
| | and the second sec | | | | A Star De Star Star | The second second | | and the second second | and the second second |

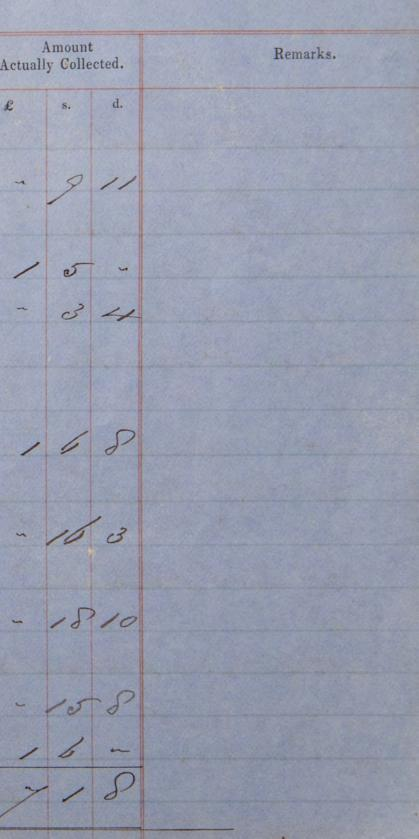
ELTHAM ROAD *

Assessment for the Year

ending, October 14th, 1863.

| | | | | | | | A | rrears. | | Tota to be | l Amou Collect | int ted. | Ex | cused. | | Unc | occupied | 1 | Un | collecte | d. | A |
|---|----|---------|--------------------|---|---------------|----|---|---------|----|---------------|-------------------|-------------|----|--------|----|-----|----------|----|----|----------|----|---|
| T | £ | s. 6 | d. | £ | s. | d. | £ | s. | d. | £ | s. | d. | £ | s. | d. | £ | s. | d. | £ | s. | d. | £ |
| | - | 3 | | - | 9 | 11 | - | - | - | - | 9 | 11 | | 1 | - | ~ | . 1 | 3 | - | ~ | | |
| | / | - | - | | | | | | | | | | | | | | | | | | | |
| | - | 5 | - | / | 5 | - | - | - | | / | 5 | | 7 | - | - | ~ | 1 | ~ | ~ | ~ | ~ | |
| 1 | - | 3 | 4 | - | 3 | 4 | - | ~ | ~ | ~ ~ | 3 | 4 | - | - | - | ~ | | ~ | ~ | - | ~ | |
| Î | - | 3 | 6 | | | | | | | | | | | | | | | | | | | |
| | ~ | 6 | S | | 1 Contraction | | | | | | | | | | | | | | | | | |
| - | U. | 16 | 6 | / | 6 | 8 | ~ | 7 | - | 1 | 6 | 8 | ~ | 2 | 5 | 2 | - | 1 | ~ | - | - | |
| | 1- | 10 | 1 | | | | | | | | 2 | | | | | | | | - | | | |
| | ~ | 6 | 3 | - | 16 | 3 | ~ | - | - | | 16 | 3 | 5 | ~ | 5 | ~ | . 5 | 1 | - | 1 | ~ | |
| | - | 13 | 6 | | | | | | | | | | | | | | - | | | | | |
| | - | 5 | 4 | - | 18 | 10 | - | 1 | 2 | - | 18 | 10 | ~ | 2 | - | 7 | - | - | - | - | - | |
| | | 10 | - | | 1 | | | | | | | | | | | | | | | | | |
| | - | 5 | - 8 | | 15 | 8 | - | - | - | - | 13 | d | - | - | - | ~ | - | - | - | - | - | |
| | - | 13 | - | | 13 | - | ~ | 13 | - | 1 | 6 | ~ | 1 | - | - | - | | ~ | ~ | - | ~ | |
| | 6 | S | S | 6 | P | S | - | 13 | - | 7 | 1 | S | | 2 | 2 | ~ | 1 | 1 | 2 | 7 | | |
| - | | | Contraction of the | | | | | | | | | | | | 1 | | | | | | | |

(11/



Cultivation No. Occupier. Owner. Description. Where Situated. Pasture Land. Acres. Acre 130 6. He bameron Johnmon Farm Stangar fr? 1 -131 Tho! Walters & Walters 132 W. Wippell W. Wippell 19 133 E. Bunker E. Bunker 134 J. armothing J. armothing 135 Even Bell Som Bell 16 136 W V Jadien J. Bell 35 137 a. Donaldon a. Donaldson 24 4 11 de Carried over to folio 112 112

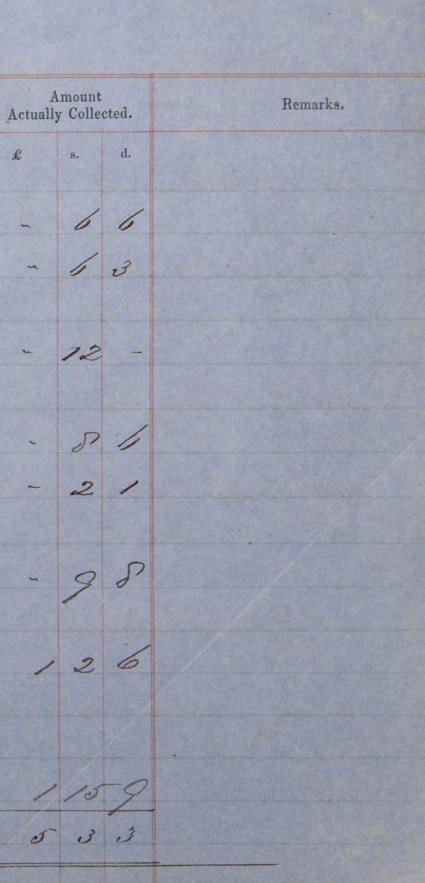
| a la tra | | | |
|----------|------------------------------|--|-------|
| Land. | Unalienated Pasture Land. | Estimated Annual Value of Buildings. | Rate. |
| s. | Acres. | £ | 0 |
| | - | - | 6 |
| 41 | | - | ?! |
| 50 | ~ | - | |
| ~ | - | - | 60 |
| 59 | ~ | ~ | 21 |
| - | - | | |
| 9 | 4 | ~ | 1/2 |
| 50 | - | | - |
| 0 | ~ | ~ | 20 |
| 10 | ~ | | ·/· |
| - | - | ~ | 6 |
| 9 | - | - | ?!~ |
| - | - | - | 9. |
| 70 | | - | ?/~ |
| 00 | ~ · · | ~ | - |
| 28 | 2-4 | 1-12 | |
| | | | |

STRICT.

ending, October 14th, 1863.

| 5 | | | | 2.324.43 | States and | Carl Carl | | Contraction of the second | | | | | | | | 19.00 | 2013 B 12 1 2 | | | | | | |
|--|---|----------|------------|----------|------------|-----------|----|---------------------------|--------|-----|----------------|-----------|-----------|-------------------|--------|------------|---------------|---------|----|--------------|----------|-------------|--|
| A Constanting of the | | | | | | | | Arı | rears. | | Total to be | Amoun | nt ed. | Ex | cused. | | Uno | ccupied | L | Unc | ollected | 1. | |
| And the statement of th | je ~ | s. 3 | d. | | £ | ъ. | d. | £ | s. | à. | £ | 8, | d. | £ | 5, | d. | £ | s. | d. | £ | 8. | d. | |
| | - | 3 | | | 1 | 6 | 6 | ~ | 5 | - | 5 | 6 | 6 | | - | ~ | 2 | 1 | 5 | ~ | ~ | | |
| | - | 6 | 3 | | - | 6 | 3 | 5 | 1 | ~ | ~ | 6 | 3 | - | - | - | 5 | ~ | 2 | - | 5 | - | |
| | ~ | 9 | 6 | | | | | | | | | | | | | | | | | | | | |
| | - | 2 | 6 | | ~ | 12 | - | - | - | 5 . | - | 12 | - | 7 | - | - | 5 | - | - | ~ | - | - | |
| | - | 5 | 6 | | | | | | | | | | | | | | | | | | | | |
| | - | 3 | | | - | 5- | 6 | - | - | - | 5 | 0 | 6 | 5 | - | ~ | 5 | 5 | ~ | - | - | - | |
| | - | 2 | 1 | | - | 2 | 1 | - | - | ~ | | 2 | 1 | 5 | | 7 | ~ | 5 | 1 | ~ | - | ~ | |
| | - | P | - | | | | | | | | | | | | | | | | | | | | |
| | 5 | / | D | | 7 | 9 | P | 2 | - | - | - | 9 | S | ~ | 5 | 5 | - | - | - | 5 | , | - | |
| | - | 17 | - 6 | | | | | | | | | - | | | | | | | | | | | |
| | ~ | 05 | 1 22-2 | | / | 2 | 6 | - | - | 1 | 1 | 2 | 6 | ~ | - | - | ~ | - | 1 | ~ | - | - | |
| | ч | 12 | - | | | | | | 1 | | | - | | | | | | | | - | | | |
| | - | 19 | ~~ | | | | | | | | | | 1 | | | 2 | | | | | | | |
| | ALL | | 2 | | 1 | 15 | 9 | | ~ | - | / | 15 | 9 | ~ | ~ | ~ | ~ | ~ | ~ | ~ | ~ | - | |
| | 5 | 3 | 3 | | 5 | 3 | 3 | - | 5 | ~ | 5 | 3 | 3 | 2 | - | * | | - | - | - | ~ | - | |
| | | 1 HOSENS | Territoria | - | - | | | NEW CONST | | | | Barres an | NOISO 22 | State Part of the | | an enterna | Reput March 1 | 1256925 | | Sere and the | 1000000 | Cost States | |

(12/



/10/

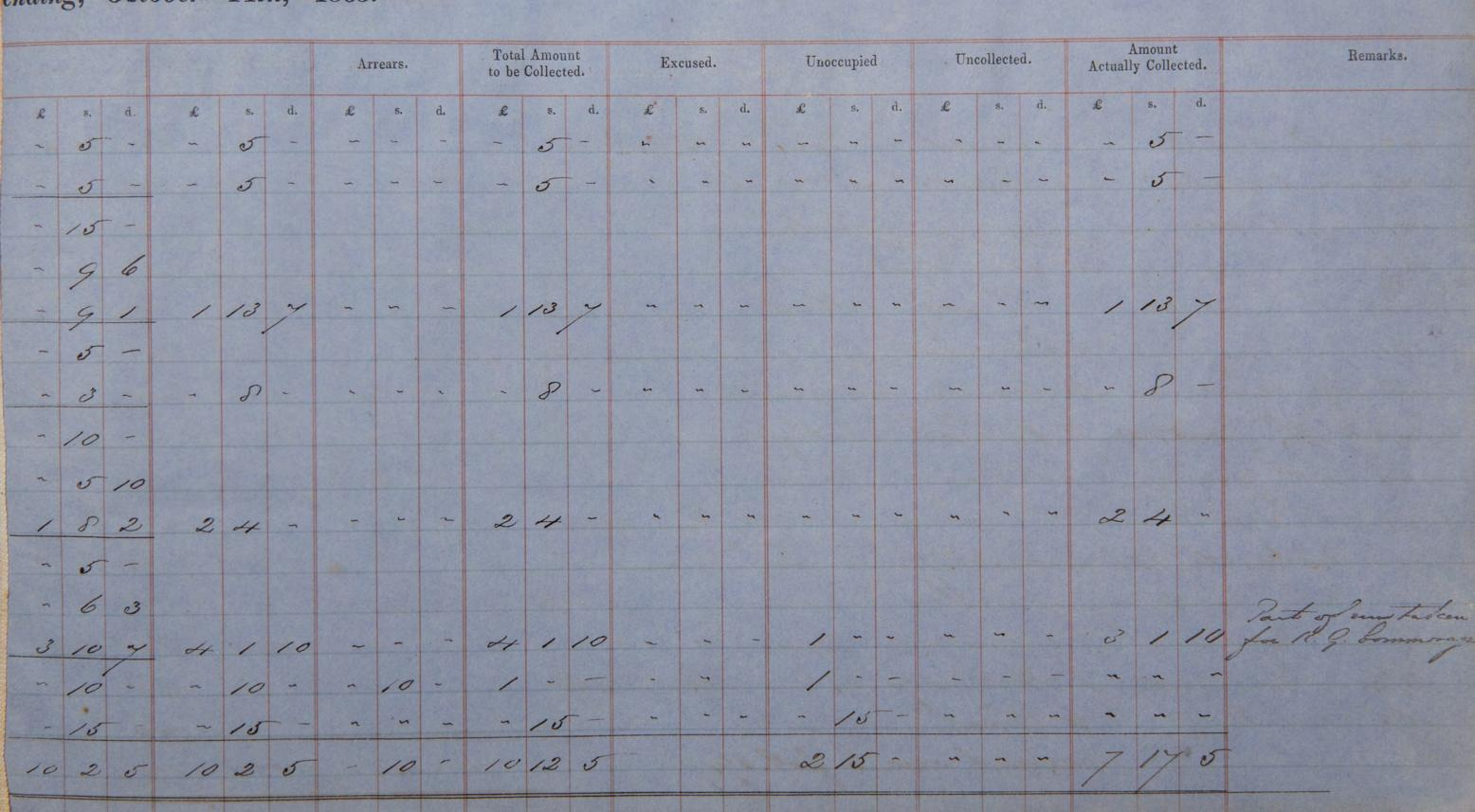
Cultivation No. Occupier. Description. Where Situated. Past Owner. Land. Acres. 138 L' Lowman Q. Hold Sbut Slangan G? 13.9 Ja! Trees J. 13ell 140 Johnston Haller Johnston Hallen Farm 30 " Gana Vilats" 141 Ja! meft 10 142 John Bell John Bell 20 " Gaua Hats -" Diamond ble 10 14.3 Loenry Hunt 6. J. Haley Station 144 9- Williams J. Williams Start Stangar go 145 2. He bameton Store " barries over to fol 19 70 14

| | and the state of State | harden Barg Barg | |
|-----------|------------------------------|--|-------|
| ure Land. | Unalienated Pasture Land. | Estimated Annual Value of Buildings. | Rate. |
| Acres. | Acres. | £ | - |
| - | ~ | 10 | . 6 |
| ~ | | 10 | - |
| 5 | - | - | |
| 27 | ~ | - | 2/2 |
| 218 | | - | 10/2 |
| ~ ~ | - | - | 6 |
| 70 | - | ~ | in |
| - | - 1 | - | 00 |
| 40 | 3 | ~ | 0/2 |
| 74 | - | ~ | - |
| 1 | - | - | 2/2 |
| 50 | - | - | · /2 |
| - | 1.780 | - | 10% |
| - | - | 20 | . % |
| - | - | 30 | - |
| 82 | 6.780 | 70 | |
| | / | 1 | |
| | | | |

0

(13)

ending, October 14th, 1863.



(14

Cultivation Pasture No. Description. Where Situated. Occupier. Owner. Land. Acre Acres. 146 Ja! Currie Currie Store Queenstown 147 R. Smith R. Smith But Shop " 148 S. Baker buratur of the dates Hotel 149 150 g. & Slarke Blacke Sbut 151 by Sabelber Ho. Sabelberg bently machine 153 W. H. Garmer & bolbeck bothage 154 Tho. young The young Halcey 155 mil buckson Mr. buckson Srewery N. 156 Hickard the Hickard the muchine 157 John Shokow J: Shokow Store 158 for bandwell & bandwell " " 159 J. Holland, J. Holland " Smith Gully 100 bha Hout 6. Abert barried over to fol 19

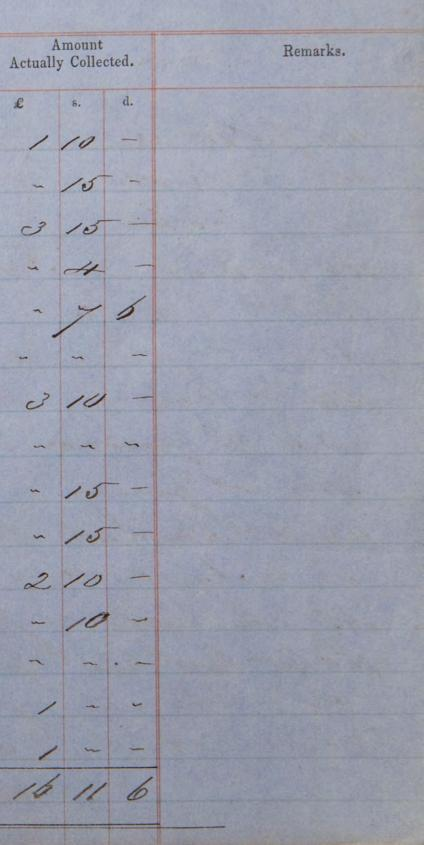
Assessment for the Year

| Land. | Unalineated Pasture Land. | Estimated Annual Value of Buildings. | Rate. |
|----------|------------------------------|--|-------|
| s. | Acres. | £ 60 | 06 |
| 5 | - | 30 | - |
| ~ | ~ | 150 | - |
| - | - | S | - |
| 1 | - | 15 | - |
| - | - | 20 | - |
| - | - | 140 | - |
| - | ~ | 15 | - |
| - | ~ | 30 | - |
| ~ | ~ | 30 | |
| - | - | 100 | - |
| - | - | 20 | - |
| 5 | 5 | 20 | ~ |
| ~ | | 40 | - |
| - | - | 40 | • |
| ~ | 1- L. | 718 | - |
| | | | |
| 1 Barris | | | |

(14)

ending, October 14th, 1863.

| | | Arrears. | Total Amount to be Collected. | Excused. | Unoccupied | Uncollected. |
|---------|-----------|----------|----------------------------------|----------------------|------------|--------------|
| £ s. d. | - £ s. d. | £ s. d. | £ 8, d. | £ s. d. [•] | £ s. d. | £ s. d. |
| 1 10 - | 1 10 - | | 1 10 - | | | * * * |
| - 15 - | ~ 15 - | | - 15 - | | | 5 |
| 3 15 - | 3 15 - | | 3 15 - | | · · · · | |
| n H - | - 4 - | ~ ~ ~ | - dt - | | | |
| - 76 | - 76 | | | ·~ ~ ~ | | |
| - 10 - | - 10 - | | ~ 10 - | | - 10 - | |
| 3 10 - | 3 10 - | | 310 - | | | ~ ~ ~ |
| - 76 | - 76 | | - 76 | | - 76 | ~ ~ ~ |
| - 15 - | - 15 - | | - 15 - | | | |
| - 15 - | - 15 - | | - 15 - | ~ ~ ~ | | |
| 2 10 - | 2 10 - | | 2 10 - | | | |
| - 10 - | - 10 - | ~ 700 - | - 10 - | | | |
| - 10 - | - 10 - | | - 10 - | | ~ 10 - | ~ ~ ~ |
| 1 | | | 1 | | | |
| 1 | 1 | | 1 | | | |
| 1710- | 17 19 - | ~ ~ ~ ~ | 17 19 - | | 176 | * ~ - |
| | 11 | | | | | |



| | | | | | Star Part And Star | | | | |
|--------------------------------|-----------------|---------------|--------------|-----------------|----------------------|---------------|------------------------------|--|-------|
| No. | Occupier. | Owner. | Description. | Where Situated. | Cultivation Land. | Pasture Land. | Unalineated Pasture Land. | Estimated Annual Value of Buildings. | Rate. |
| | 202 | | | | Acres. | Acres. | Acres. | £ | 0 |
| 161 | Ja! m? Thereton | I. m. Therton | Jarm | gana Flats | 5 | ~ | | n | 6 |
| 4 | " | " | " | # | - | 1.226 | | ~ | |
| . 11 | " | | Station | " | ~ | - | 7.600 | ~ | 1/2 |
| and share the second states of | Im hicholdon | hom pickollow | Farm | " " | 23 | ~ | - | - | 2 |
| | " | " | " | 4 | - | 3.992 | 100 1 2 - A | ~ | 1/2 |
| " | " | | Station | " | 6 ~ 1 | | 5.000 | - | 1.10 |
| 163 | " | " | Farm | Balry | 7 | ~ | ~ | ~ | 6 |
| | | | | | - | 633 | - | ~ | 10% |
| 4 | " | " | | " | | 000 | , | | 12, |
| 11 | " | " | Hation | 17 | ~ | ~ | 16.000 | - | 18 |
| 164 | Som Herbert | Som Herbert | Farm | Garra Flats | - 10 | | | ~ | 6 |
| 11 | " | " | " | " | ~ | 194 | ~ | - | 1/2 |
| 145 | 1. He. Petty | J. H. Petty | Sbut | " | n | | - | 10 | 16 |
| 11/1 | Even Bell fin. | Le. Bell Sun? | Farm | " | 16 | ·~ | ~ | - | 7 |
| | | " | " | 1 | :- | 1248 | - | ~ | 12 |
| 4 | " | | Station | " | 2 | | 12.000 | - | 18 |
| | | Carried ove | · lo fol 1 | 9 | 11 | 7.293 | 40.680 | 11 | |
| | | | / | | | | | | |

(15)

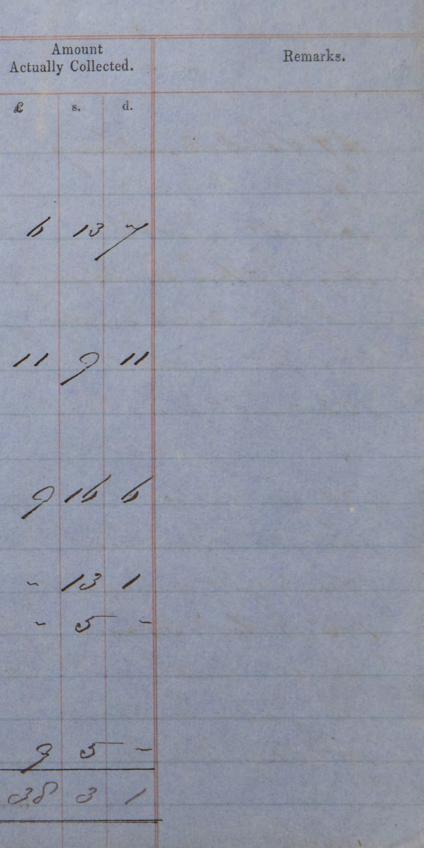
ELTHAM ROAD

V DISTRICT.

ending, October 14th, 1863.

| A STATE WE AND AND AND AND | | | | | | |
|----------------------------|---------|----------|----------------------------------|---|--------------------------|--------------|
| | | Arrears. | Total Amount to be Collected. | Excused. | Unoccupied | Uncollected. |
| £ s. d. | £ s. d. | £ 5. d. | £ s. d. | £ s. d. | £ s. d. | £ s. d. |
| - 26 | | | | the second se | and the second | |
| 2 11 1 | | | | | | |
| | 6 13 Y | | 6 13 7 | | | |
| - 116 | | | | | | |
| 864 | | | | | | |
| 2 12 1 | 11 9 11 | . ~ ~ ~ | 11 9 11 | | | |
| - 3 6 | | | | | | |
| 1 1 4 | | | | | | |
| 865 | 9166 | | 9166 | ~ ~ ~ | | |
| - 5 - | | | | | | |
| - 81 | - 13 1 | 5 | n 13 1 | | | |
| - 5 - | - 5 - | ~ ~ ~ | - 5 - | | ~ ~ ~ | |
| - 2 - | | | | | | |
| 212 - | | | | | | |
| 6 5 - | 95- | | 95- | | | |
| 3831 | 38 3 1 | | 38.31 | | | |
| Reconcered to the second | | | | | Lassancias colors divers | |

(15/



1161

Cultivation No. Where Situated. Pasture Description. Occupier. Owner. Land. Acre Acres. 167 Thos amsthong & armthong Jarm Gaua Flats 18 10 168 hom Little Um Little Land 10 169 John Wilson J. Houtchinden 39 10 Ja. Williamson J. Williamson 30 141 Som belis Som belis 20 172 Tho Walter J. Walters " 173 fa Walter Ja Walter 15 20 174 J. J. P. Donaldson J. Donaldson 175 Edw? Frand E. Evand 30 y 14 Station 176 John Wilson a. Watson Land Carried over to fol 19 4.6 2.3

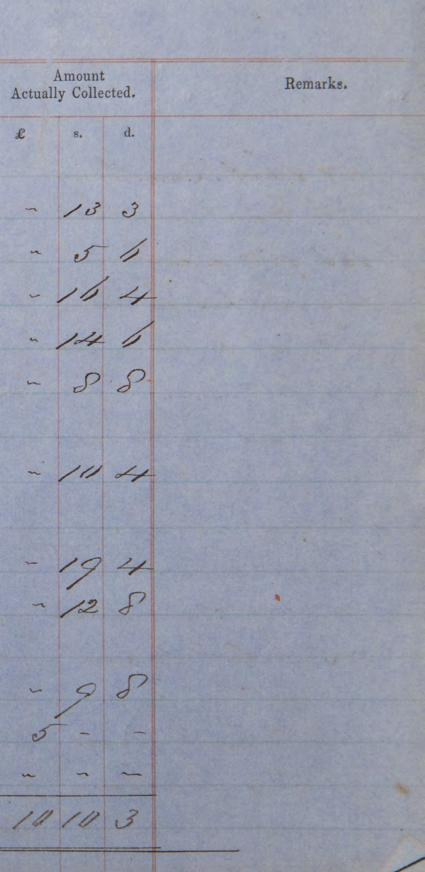
| | | Sun Lore Charles Sult | Charles Standard Stand |
|--------|------------------------------|--|------------------------|
| Land. | Unalineated Pasture Land. | Estimated Annual Value of Buildings. | • Rate. |
| s. | Acres. | £ | 06 |
| 2 | ~ | - | 2/2 |
| 3 | - | - | 01.2 |
| 2 | ~ | - | ?! |
| 57 | ~ | - | 10% |
| ,8 | - | - | 01/2 |
| | | - | 10 |
| 6 | 1 | - | 0/2 |
| ~ | - | ~ | 100 |
| 24 | ~ | - | ?!~ |
| 4 | - | _ | 10% |
| | - | - | 00 |
| 8 | ~ | - | 2/2 |
| - | 9.600 | - | 12 |
| -5 | | ~ | 1/2 |
| 46 | 9.000 | ~ | |
| 258.99 | | | |

1

ending, October 14th, 1863.

| | | | Arrears. | Total Amount to be Collected. | Excused. | Unoccupied | Uncollected. | |
|--|-----------------------------------|---------|--|----------------------------------|----------|---------------------------------|--------------|---------|
| Contraction of the local division of the loc | £ 8. d. | £ s. d | l. L s. d. | £ . d. | £ s. d. | £ s. d. | L s. d. | |
| | - 4 3 | - 13 0 | 3 | - 13 3 | | | | |
| | - 56 | - 5 4 | 6 | - 56 | * * * | | | |
| | - 16 4 | - 16 4 | 4 | 16 4 | | | | |
| | - 144 6 | | 6 | - 14 6 | | | | |
| | - 88 | - 8 8 | P | - 88 | | | | |
| | - 3 - | | | | | | | |
| | - 74 | ~ 10 4 | 4 | - 10 4 | | | | |
| | - 46 | | | | | | | |
| | - 11 10 | - 19 4 | 41 | - 19 4 | | ~ ~ ~ | | |
| | - 12 8 | - 12 8 | · · · · | - 12 8 | | | ~ ~ ~ | |
| | - 36 | | | | | | | |
| | - 6 2 | - 9 0 | D | - 98 | | | | |
| | 5 | 5 | | | ~ ~ ~ | | | |
| | - 11 7 | - 11 ; | 11 " | 133 | | | 1 3 2 | |
| | 11 1 10 | 11 1 10 | 0 - 117 | . 11 13 5 | | | 1 3 2 | |
| | Contraction and the second second | | AND CONFERENCES INCOMENCE AND INCOMENT | | | Contract Contract Participation | | all and |

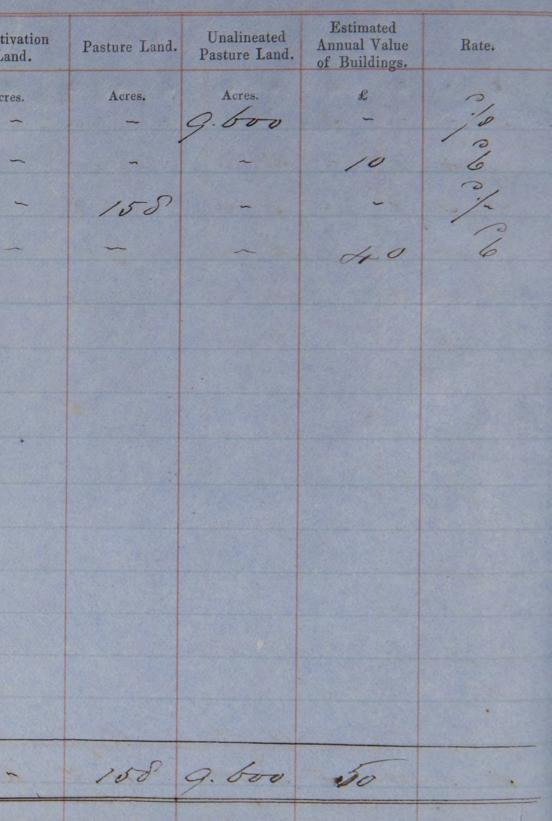
(16/



(17)

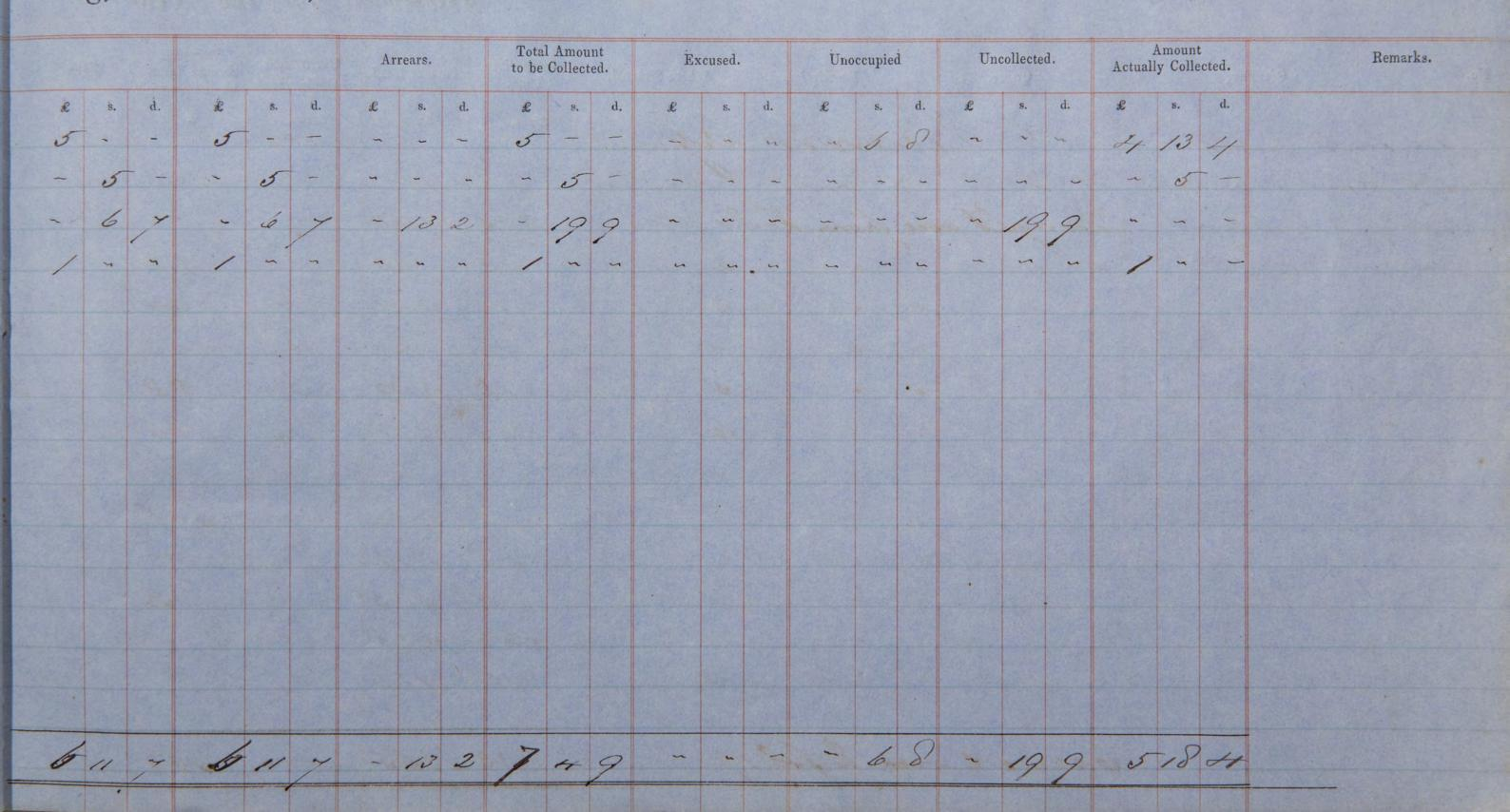
Cultivation No. Occupier. Pasture Land. Where Situated. Owner. Description. Land. 178 mehret Smith 179 Phat Walker Son Bell Sout Game breek - - 9.500 199 Chat Walker Son Bell Sout Gama Flats - - - 1 180 G. D. Dourliget G. D. Dourliget Land & Settam - 158 -181 & Joude & Jonde Hale Blueenthen - - - -Acres. Acres. Carries over to fol 10

ELTHAM ROA



* DISTRICT.

ending, October 14th, 1863.



(17)

(18)

| | | | | | Cultivation | Pasture Land. | Unalineated | Estimated Annual Value | Rate. |
|-----|-----------|--------------|--------------|-----------------|---|---------------|---------------|---------------------------|---------|
| No. | Occupier. | Owner. | Description. | Where Situated. | Land. | Pasture Land. | Pasture Land. | of Buildings. | |
| | | | mmo | 2311 | Acres. | Acres. | Acres. | £ | |
| | | | | 1 | | | | | |
| | | Georght over | from Fol | 21 | 275 | 1343 | - | | · · · · |
| - | | | " " | 2 | 10 | 50 | - | 124 | - |
| | | | 1 1 | 3 | 39 | 911 | - | 104 | |
| | | 11 11 | 11 11 | 4 | ALL THE REAL PROPERTY AND A DESCRIPTION OF A DESCRIPTION OF A DESCRIPTION OF A DESCRIPTIONO | d+1 | ~ ~ | 143 | |
| | | " " | * " | 5 | 18 | 319 | and the | 88 | |
| - | | 11 " | 71 11 | 6 | 55 | 138 | ~ | 60 | |
| | | - 11 11 | 11 11 | 7 | - | - | - | 276 | |
| | | " " | " " | 8 | 2 | 10 | ~ | 606 | |
| | | 11 12 | " | 9 | 8.5 | 312 | - | 37 | |
| | | " | <i>v</i> , | 10 | The second s | 335 | | 12 | |
| | | 11. 1. | | 11 | Contraction of the Contraction of the Contract | 1578 | | - | |
| | | " " | " | 12 | 112 | 1128 | - | - | |
| | | Carried or | a to fol 1 | 9 | 833 | 6845 | | 1453 | 11/20 |
| | | | 1 | | Concernance of | 2 | | | |

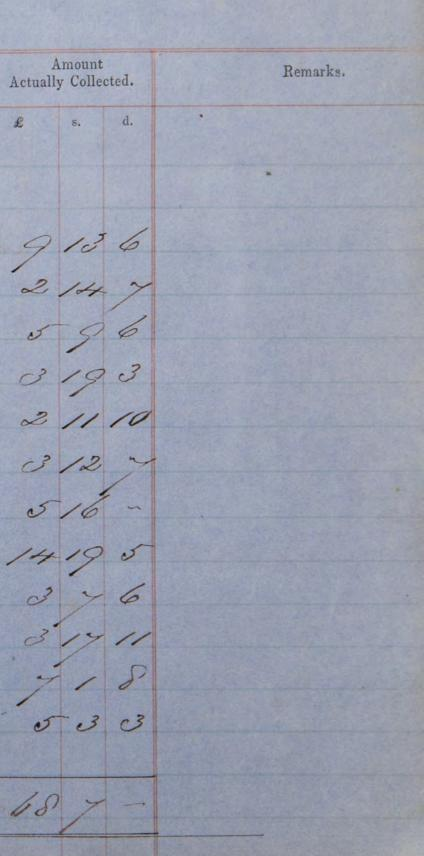
ELTHAM ROAD

^C DISTRICT.

(18/

ending, October 14th, 1863.

| | | | | | 4 | | Arı | ears. | | | Amoun Collecto | | Ex | cused. | | Uno | ccupied | | Unc | collected | | |
|------------------------|---------|------------|-------------|----------------------|-----------------------|--|---------|----------------|---------------|-----------|-------------------|-----------|----------------|-------------------|---------------|--------------|----------------------|----------------|---------|-----------|----------------|---------------------------------------|
| A COMPANY OF A COMPANY | £ | 8. | d. | £ | g, | d, | £ | s. | d. | £ | 2. | d. | £ | S. | d. | £ | s. | d. | £ | s. | d. | |
| | | | - | | - | | | | | | | | | | | | 1 | | | | | |
| | 9 | 13 | 6 | 9 | 13 | 6 | - | 1 | - | 9 | 13 | 6 | - | ~ | - | | 5 | | and and | | - | |
| | State - | | Y | | ALC: NOT THE OWNER OF | Contraction of the local distance of the loc | - | - | - | 3 | 10 | 7 | - ~ | 3 | 6 | - | S | 6 | ~ | 4 | ~ | |
| | 5 | ģ | 6 | 5 | 9 | 6 | - | 5 | 6 | 5 | 15 | | ~ . | 5 | - | n | 5 | 6 | ~ | | - | |
| 10 | 4 | 2 | 9 | H | 2 | 9 | ~ | ~ | 7 | 4 | 2 | 9 | ~ | 2 | - | ~ | 3 | 6 | - | 5 | - | |
| | | | 4 | | 1 | 4 | - | 1 | - | 3 | 6 | 4 | - | 4 | 2 | n | 10 | 6 | ~ | - | - | |
| | 4 | 4 | / | 4 | 4 | / | - | - | - | 4 | 4 | 1 | - | 3 | - | - | S | 6 | ~ | ~ | - | |
| | 6 | 18 | - | 6 | 10 | - | - | - | ~ | 6 | 18 | - | 5 | - | ~ | 7 | 18 | A | n | H | - | |
| | 10 | 4 | 5 | 15 | 4 | 5 | | 5 | - | 15 | 4 | 5 | - | ~ | ~ | ~ | 5 | | ~ | ~ | ~ | |
| | 3 | 14 | - | 3 | 14 | - | 5 | 2 | ~ | 3 | 14 | - | - | ~ | 2 | ~ | 5 | | . ~ | 1 | 6 | |
| | 3 | 14 | 3 | 3 | 14 | 3 | - | 11 | 3 | 4 | 5 | 6 | | H | 7 | ~ | 7 | 5 | ~ | 3 | - | |
| | 6 | D | S | 6 | S | P | - | 13 | - | 7 | 1 | S | 2 | - | ~ | ~ | - | - | ~ | 2 | - | |
| | 5 | 3 | 3 | 5 | 3 | 3 | - | - | - | 5 | 3 | 3 | - | - | | - | - | - | - | - | - | · · · · · · · · · · · · · · · · · · · |
| | | 1 | No. No. | | | | | | | | | | | | 4 | | | | | | | |
| and a second | 71 | 9 | 41 | 71 | 9 | 4 | 1 | 9 | 9 | 72 | 19 | 1 | - | 15 | 1 | . 3 | H | 6 | - | 12 | 6 | |
| | A STATE | Pre alland | and a state | Frank and the second | ALL CALL | 1 Martineter | F. 3. 7 | and the second | and a the sea | CLE AND A | E. C. C. | total and | all the second | C. E. M. M. C. C. | The second of | COLORES STAT | a state of the state | and the second | | N Prairie | and the second | |



(19)

ELTHAM ROAD

| No. | Occupier. | Owner. | Description. | Where Situated. | Cultivation Land. | Pasture Land. | Unalineated Pasture Land. | Estimated Annual Value of Buildings. | Rate. |
|-----|-----------|-------------|---|-----------------|----------------------|---------------|------------------------------|--|--------|
| | | | 1 | - 1 - 1 | Acres. | f Acres. | Acres. | £ | 4 |
| | • | | Junion | rary | | | | | |
| | | Being to ou | a from ord | 13 | 70 | 14.82 | 6.780 | 70 | 3 . 20 |
| | | | " " | 14 | | | | 70 718 10 | |
| | | 11 11 | | 15 | 61 | 7.293. | 40.680 | 10 | |
| | | 11. 1 | , | 16 | 46 | 2.376 | 9.600 | | |
| | | 1 1 | | | | 158 | 9.000 | 2) | |
| | | 11 11 | | 18 | 833 | 6.845 | | 14 53 | |
| | | | 2 | | | 1 LANG | | | |
| | | | | | 1110 | 10.174 | 66. 1160 | 23.11 | 1. 34 |
| | | | | | | | | | |
| | | | | | | | | | |
| | | | | | | | | | |
| | | | | | | | | | |
| | | | | | | | | | |
| | | | | | 10 | | | | |
| | | | | | | | | | |

ending, October 14th, 1863.

Total Amount Arrears. Excused. Unoccupied Uncollected. to be Collected. & s. d. 1719 - 1719 - - - - 1719 - - - 176 - - - 1/116 11 1 10 11 1 10 - 11 7 11 13 5 - - - - 1 3 2 10 10 3 6117 6117 - 132 749 - - - 68 - 199 518 4 71947194 19972191 - 151 346 - 126 187 -155 7 3 155 7 3 3 4 6 150 11 9 - 15 1 7 13 8 2 15 5 147 7 4 Hengstorke

(19/

