

The document following this cover sheet is an imaged document supplied by LANDATA®, Secure Electronic Registries Victoria.

| Document Type | Cancelled Title |
|------------------------------|------------------|
| Document Identification | 9558/669 |
| Number of Pages | 6 |
| (excluding this cover sheet) | |
| Document Assembled | 10/07/2024 16:50 |

Copyright and disclaimer notice:

© State of Victoria. This publication is copyright and includes confidential information. No part may be reproduced by any process except in accordance with the provisions of the Copyright Act or pursuant to a written agreement. The State of Victoria does not warrant the accuracy or completeness of the information in this publication and any person using or relying upon such information does so on the basis that the State of Victoria shall bear no responsibility or liability whatsoever for any errors, faults, defects or omissions in the information.

The document is invalid if this cover sheet is removed or altered.



DENYS LYONEL TOLLEMACHE OPPE of Manor Farm Newnham Basingstoke - - -Hants England Director as to seventy four equal undivided One - - - hundredth parts or shares HENRY BISSETT JOHNSON of "Yarra Brae" - - -Wonga Park Primary Producer as to twenty five equal undivided One - - -hundredth parts or shares and FRANK ERIC SHIER of 16 Salisbury Street-Balwyn Director as to One equal undivided One hundredth part or share -are proprietors as TENANTS IN COMMON of an estate in fee simple subject -to the encumbrances notified hereunder in all that piece of land in the --Parish of Warrandyte County of Evelyn being part of LotA on Plan of - --Subdivision No.124608 and being part of Crown Section 6 which land is --shown enclosed by continuous lines on the map on the sheet annexed hereto-

DATED the 31st day of August 1983

いたたいというないの事業は

istrar of Titles



ENCUMBRANCES REFERRED TO

As to the land shown marked B -

THE EASEMENT to the State Electricity Commission of Victoria created by - - Instrument H472931 -

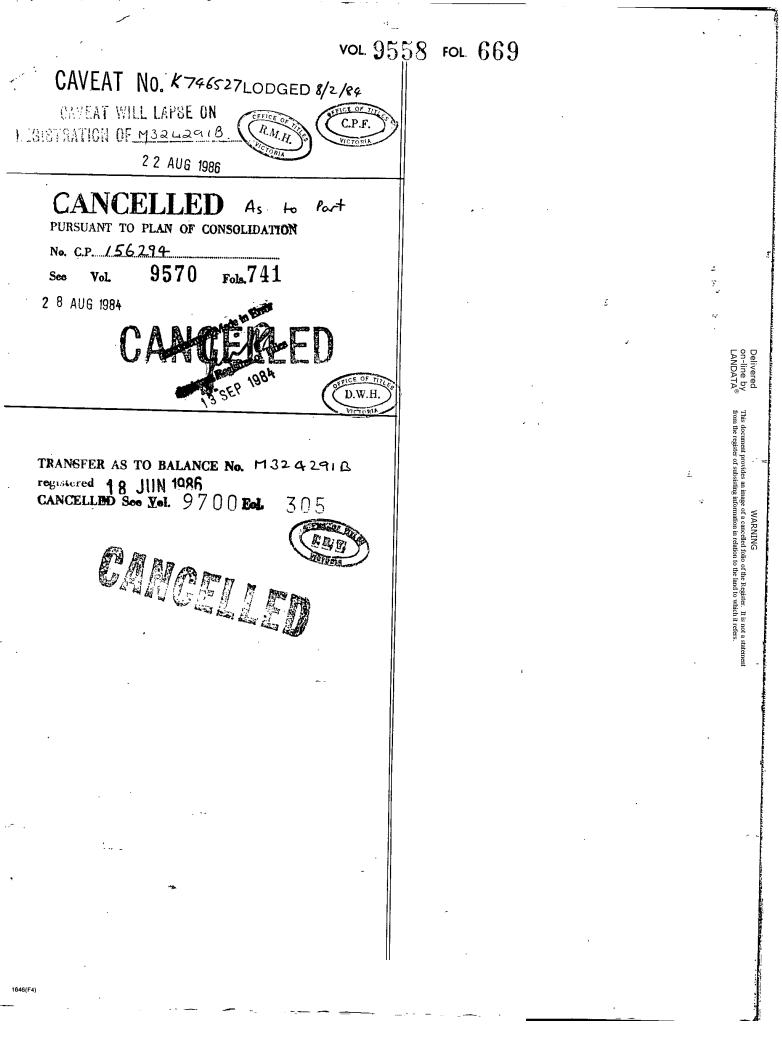
PLAN CP. 156294 . AFRECIS LAND HEREIN

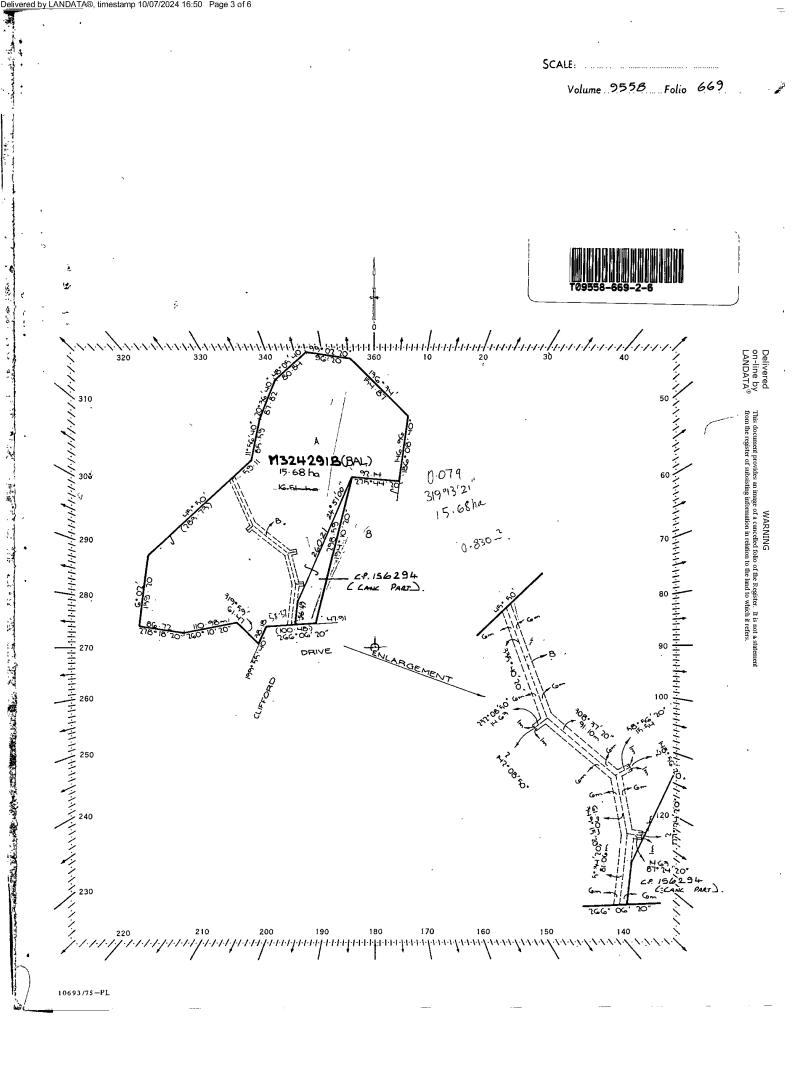



Derived From Vol.8769 Fol.265 [•] K529055

MEASUREMENTS ARE IN METRES

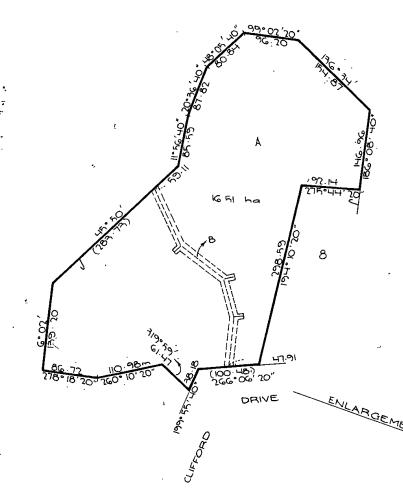


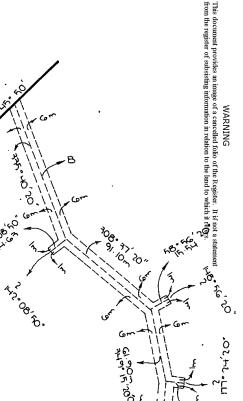






ANNEXED SHEET REFERRED TO IN CERTIFICATE OF TITLE YOL. 9558 FOL. 669 ASSISTANT REGISTRAR OF TITLES





Delivered on-line by

.



Delivered TA®, timestamp 10/07/2024 16:50 Page 6 of 6 ÷ Ş :. Natural Resources and Environment AGRICULTURE + RESOURCES + CONSERVATION + LAND MANAGEMENT Intentionally BLANK

ź

150503/4

£ ÷

×

Delivered on-line by LANDATA®

This document provides an it from the register of subsisting

information in relation to the land to of a cancelled WARNING

folio of the

er. It is not a stater which it refers.