

Copyright State of Victoria. No part of this publication may be reproduced except as permitted by the Copyright Act 1968 (Cth), to comply with a statutory requirement or pursuant to a written agreement. The information is only valid at the time and in the form obtained from the LANDATA REGD TM System. None of the State of Victoria, its agents or contractors, accepts responsibility for any subsequent publication or reproduction of the information.

The Victorian Government acknowledges the Traditional Owners of Victoria and pays respects to their ongoing connection to their Country, History and Culture. The Victorian Government extends this respect to their Elders, past, present and emerging.

HISTORICAL SEARCH STATEMENT

Land Use Victoria

Page 1 of 10

Produced 04/07/2024 06:12 PM

Volume 8788 Folio 369

Folio Creation: Created as paper folio continued as computer folio

Parent title Volume 06825 Folio 877

RECORD OF HISTORICAL DEALINGS

Date Lodged for Date Recorded Dealing Imaged Dealing Type and

Registration on Register Details

RECORD OF VOTS DEALINGS

Date Lodged for Date Recorded Dealing Imaged

Registration on Register

19/11/2019 19/11/2019 AS721008K Y

RECORDING OF DISPOSITION OF LAND

FROM:

NANCY SHETLAND PTY LTD

TO:

MANNINGHAM CITY COUNCIL

RESULTING PROPRIETORSHIP:

Estate Fee Simple

Sole Proprietor

MANNINGHAM CITY COUNCIL of 699 DONCASTER ROAD DONCASTER VIC 3108

AS721008K 19/11/2019

STATEMENT END

VOTS Snapshot

VOLUME 08788 FOLIO 369 124080303044L Produced 19/11/2019 10:01 AM

LAND DESCRIPTION

Road R1 on Plan of Subdivision 085143. PARENT TITLE Volume 06825 Folio 877 Created by instrument D450401 17/07/1969

REGISTERED PROPRIETOR

Estate Fee Simple
Sole Proprietor
NANCY SHETLAND PTY LTD of 7 ULTIMO COURT TOORAK
D450401 17/07/1969

Title 8788/369 Page 1 of 10



Topyright State of Victoria. No part of this publication may be reproduced except as permitted by the Copyright Act 1968 (Cth), to comply with a statutory requirement or pursuant to a written agreement. The information is only valid at the time and in the form obtained from the LANDATA REGD TM System. None of the State of Victoria, its agents or contractors, accepts responsibility for any subsequent publication or reproduction of the information.

The Victorian Government acknowledges the Traditional Owners of Victoria and pays respects to their ongoing connection to their Country, History and Culture. The Victorian Government extends this respect to their Elders, past, present and emerging.

HISTORICAL SEARCH STATEMENT

Land Use Victoria

Page 2 of 10

ENCUMBRANCES, CAVEATS AND NOTICES

Any encumbrances created by Section 98 Transfer of Land Act 1958 or Section 24 Subdivision Act 1988 and any other encumbrances shown or entered on the plan or imaged folio set out under DIAGRAM LOCATION below.

DIAGRAM LOCATION

SEE LP085143 FOR FURTHER DETAILS AND BOUNDARIES

Paper Title Images

8788/369 - Version 0, Date 08/03/2000

Title 8788/369 Page 2 of 10

ORIGINAL

NOT TO BE TAKEN FROM THE OFFICE OF TITLES



REGISTER BOOK

VOL. 8788 FOL. 369

Certificate of Title

UNDER THE "TRANSFER OF LAND ACT"

Assistant Registrar of Titles

VICTORIA VICTORIA

ENCUMBRANCES REFERRED TO

THE WHOLE/OR PART OF
THE WITHIN LAND HAS
BEEN SUBDIVIDED SEE
Unrewistered Plan 2018043

No. D450402

to ALBERT ARTHUR

INSTRUMENT

to LENSWORTH FINANCE

y 1969



CAVEAT NOD533916 LODGED 15 OCT 1969

Affecting part of the land herein Lot No. 15 p/s 85143

Caveat transferred to new C/T

CANCELLED AS TO PART

Pursuant to Regulation 12 and Titles issued as set out hereunder on 19 November 1969 Lots / to/6 in Vol 8801 Fol

to Vol 8801 Fol

1. 85143.

CANCELLED AS TO PART

Pursuant to Regulation 12 and Titles

issued as set out hereunder on 4th August 1976

Lots /7 to 2/ in Vol 915201

to Vol 9152

Lots B to In Vol

to No. 9152, 1

IP 118043.





T08788-369-1-3

V.8788 F. 369 Delivered by LANDATA®, timestamp 04/07/2024 18:12 Page 3 of 8 ANNEXED SHEET REFERRED TO IN CERTIFICATE OF TITLE YOL 8788 FOL 369

ASSISTANT REGISTRAR OF TITLES YARRA CR ALLOT. RIVER 5 ROAD CR ALLOT. CR. ALLOT. 4A 97 6825/875 R CR ALLOT THE MEASUREMENTS ARE IN LINKS



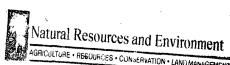


INTENTIONALLY



Volume 8788 Folio 369 6825

L.P. 85143 cancels the whole of C/T V. 6825 F876 and part of C/T V8788 F369 being Lots 1 to 16 on said LP 16 certs to issue HARTLEY LOT A 843* -3* -18* V.8788 F.369 P. 118043 15,-1,-386 \$1,0001 0,0 F. 875 V.8788 F.369 MARAY L.P. 85143 V.8788 F. 369 gh 6/11/63 Sheet 1. Delivered by LANDATA®, timestamp 04/07/2024 18:12 Page 6 of 8

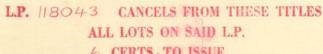


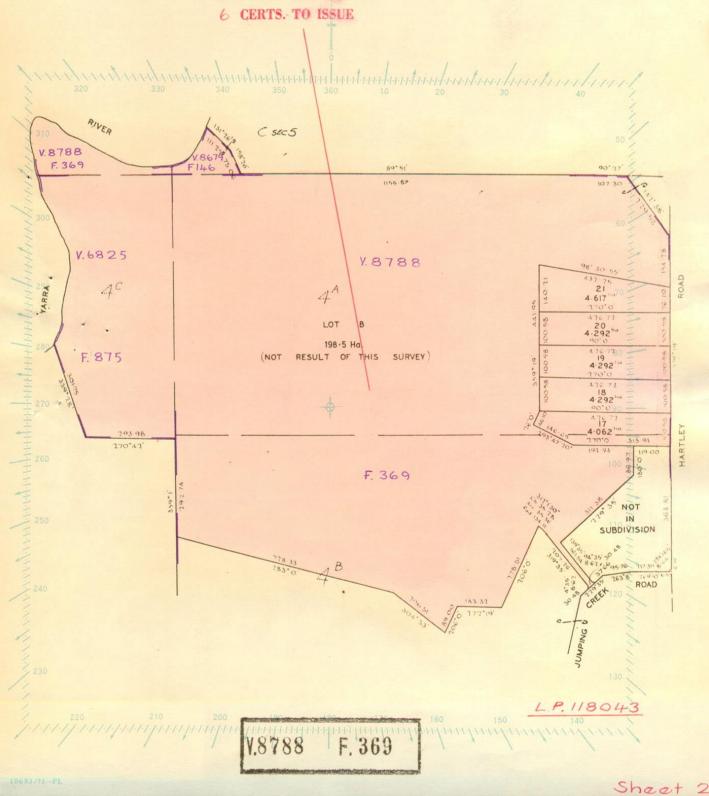
BLANK



SCALE:

Volume 8788Folio 369
" 6825 " 875
" 8679 " 146







INTENTIONALLY BLANK

