

The document following this cover sheet is an imaged document supplied by LANDATA®, Secure Electronic Registries Victoria.

Document Type	Cancelled Title
Document Identification	9436/876
Number of Pages	4
(excluding this cover sheet)	
Document Assembled	07/08/2024 22:28

Copyright and disclaimer notice:

© State of Victoria. This publication is copyright and includes confidential information. No part may be reproduced by any process except in accordance with the provisions of the Copyright Act or pursuant to a written agreement. The State of Victoria does not warrant the accuracy or completeness of the information in this publication and any person using or relying upon such information does so on the basis that the State of Victoria shall bear no responsibility or liability whatsoever for any errors, faults, defects or omissions in the information.

The document is invalid if this cover sheet is removed or altered.

ORIGINAL NOT TO BE TAKEN FROM THE OFFICE

ANDATA®, timestamp 07/08/2024 22:27 Page 1 of 4

OF TITLE



CANCELLED REGISTER BOOK

vol. 9436 fol. 876

Certificate of Title

UNDER THE "TRANSFER OF LAND ACT"

GEORGE ROBERT UPTON of 39 Carinya Street Queenbeyan New South Wales Public Servant as to two equal undivided fifth parts or shares LILLIAN MAY PETTERD of 31 Bartlett Avenue Croydon BEVERLEY JOAN KENNEDY of 15 Clematis Avenue West Rosebud and MARGARET ELAINE FANKHAUSER of 8 Lindau Drive Vermont South Married Women each as to one equal undivided fifth part or share are proprietors as TENANTS IN COMMON of an estate in fee simple subject to the encumbrances notified hereunder in so much as lies above the depth of 15.24 METRES below the surface of all that land in the Parish of Warrandyte County of Evelyn being Lot 7 Plan of Subdivision No.135108 which land is shown enclosed by continuous lines on the map on the sheet annexed hereto and identified by that lot number

Issued under Regulation 12 -Derived From Vol.9130 Fol.957 25/9/'81

1. Hiddicombe



lation to the

land

of the Register.

It is not

Assistant Registrar of Titles

ENCUMBRANCES REFERRED TO

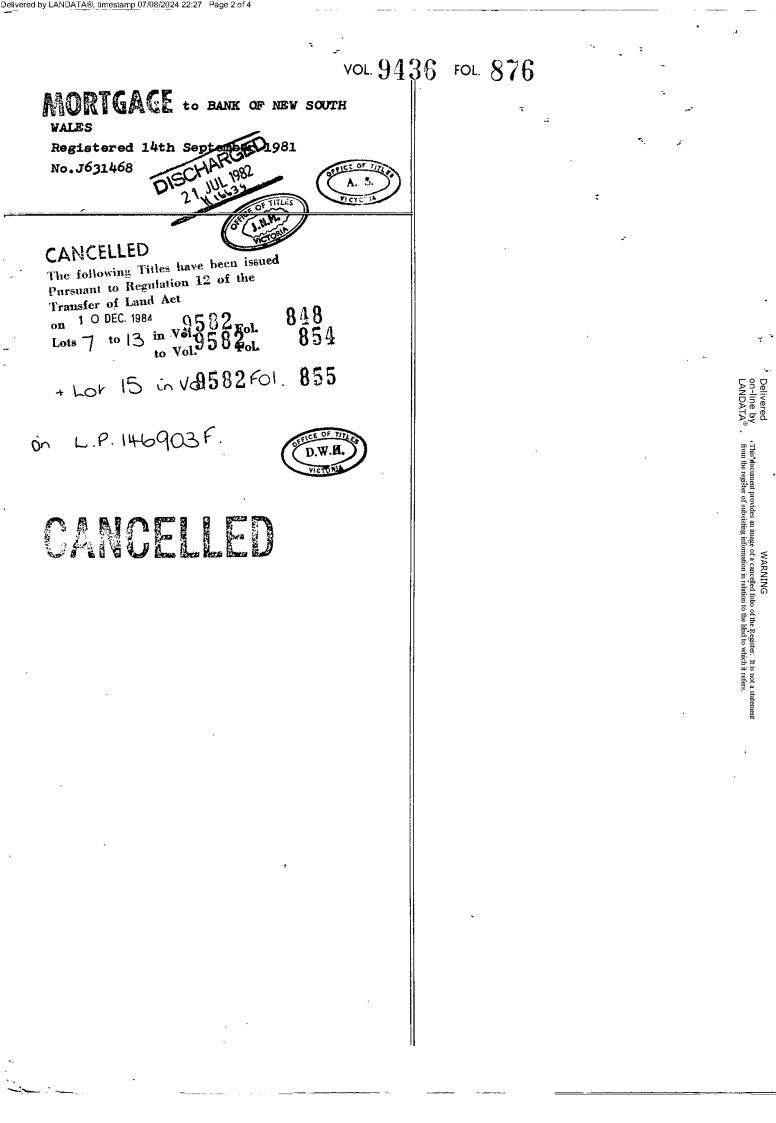
As to any part of the land marked E-1 on the map that lies within the above-mentioned Lot -

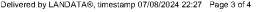
THE EASEMENTS (if any) existing over the same by virtue of Section 98 of the Transfer of Land Act -

PLAN LP146903 F & LP146904D AFFECTS LAND HEREIN

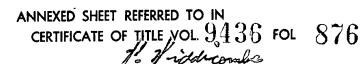


T09436 876 4 0





ï



ASSISTANT REGISTRAR OF TITLES

on-line by LANDATA®

This document pr from the register

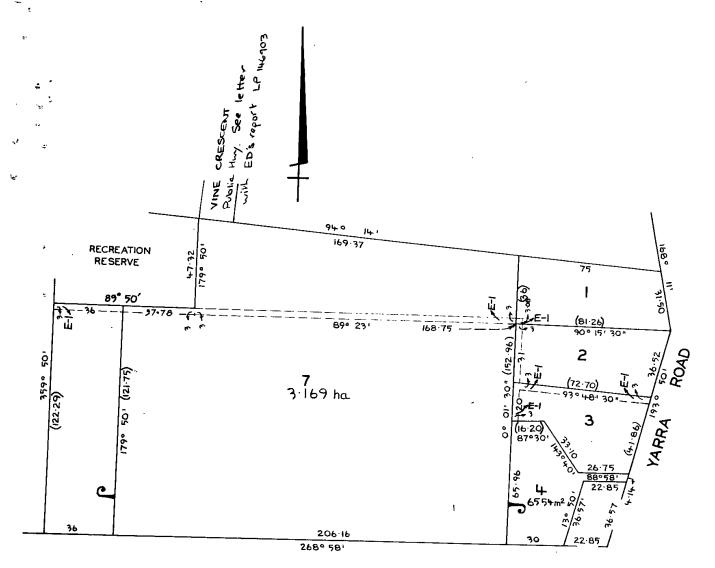
VARNING

tion in relation to the land to which it

not a sta refers.

neni

folio of the Register.



LAUNDERS

AVENUE



LENGTHS ARE IN METRES AREAS (IF SHOWN) ARE IN HECTARES (AQ) LUL



Delivered by LANDATA®, timestamp 07/08/2024 22:27 Page 4 of 4

1 :

INTENTIONALLY BLANK

Delivered on-line by LANDATA[®], from the register of subsisting information in felation to the laped to which it refers.

ï