

Topyright State of Victoria. No part of this publication may be reproduced except as permitted by the Copyright Act 1968 (Cth), to comply with a statutory requirement or pursuant to a written agreement. The information is only valid at the time and in the form obtained from the LANDATA REGD TM System. None of the State of Victoria, its agents or contractors, accepts responsibility for any subsequent publication or reproduction of the information.

The Victorian Government acknowledges the Traditional Owners of Victoria and pays respects to their ongoing connection to their Country, History and Culture. The Victorian Government extends this respect to their Elders, past, present and emerging.

HISTORICAL SEARCH STATEMENT

Land Use Victoria

Page 1 of 7

Produced 21/11/2024 08:41 AM

Volume 4296 Folio 011

Folio Creation: Details Unknown

Parent title Volume 04296 Folio 010

STATEMENT END

VOTS Snapshot

NIL

Paper Title Images

4296/011 - Edition 2, Version 0, Date 27/11/1999

Title 4296/011 Page 1 of 7

Delivered by LANDATA®, timestamp 21/11/2024 08:41 Page 1 of 6

FOL.

VOL.

ORIGINAL

NOT TO BE TAKEN FROM THE OFFICE OF TITLES



CANCELLED REGISTER BOOK

VOL. 4296 FOL. 011

Certificate of Title

UNDER THE "TRANSFER OF LAND ACT"

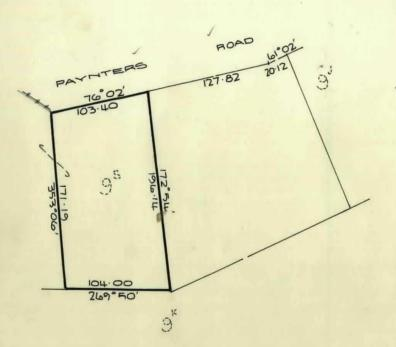
DATED the 23rd day of April 1982

Junt

Assistant Registrar of Titles



ENCUMBRANCES REFERRED TO





PLAN LP 200 888 Y AFFECTS LAND HEREIN

Derived from Vol.4296 Fol.010 J899871

#

TRANSFER AS TO PART No. 2853/03P

registered 2 6 AUG 1985 CANCELLED AS TO PART See Vol. 9632 Fol. 408



CANCELLED

The following Titles have been issued Pursuant to Regulation 12 of the

Transfer of Land Act

on 7-10-1985 LOIS ONE to

in V9 6 3 5Fol 5 9 8 in V9 6 3 5Fol 5 9 9

ON LP200888Y

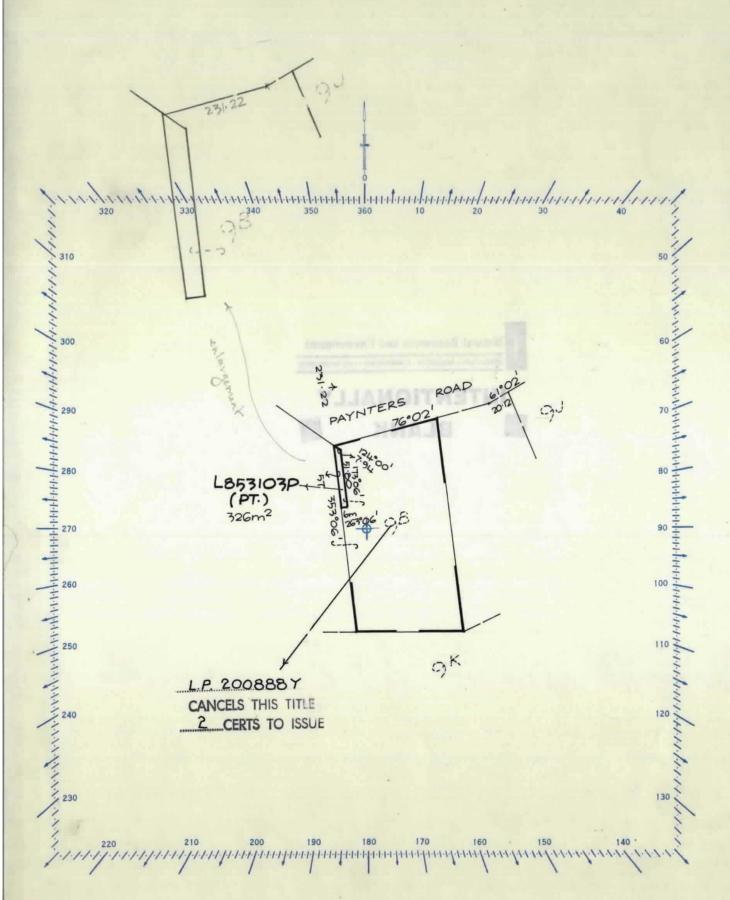
CANCELLED


T04296-011-02%-2-9

SCALE 1:3000

Volume 4296 Folio 011

LENGTHS ARE IN METRES





Not to be dealt with outside the Titles Office, ORIGINAL CERTIFICATE.

VICTORIA.

UNDER THE "TRANSFER OF LAND ACT 1915."

Alics Collyer of Boundary Road North Melbourne Married Woman is - - now the proprietor of an Estate in Fee-simple, subject to the Encumbrances All this piece of Sand, delineated and coloured note notified hereunder in the surface and down to the depth of fifty feet below the surface of ALL THAT pieceof land delineated and colored purple on the map in the margin, containing Four acres

Two roods and Twenty-seven perches or thereabouts, being part of Crown Allotment - --Nine Parish of Warrandyte County of Evelyn - -

T04296-011-01%-1-9

Dated the thousand nine hundred and MORT UNITS | SI WA

day of

November

4296Fol. Application 859010 Transfer. 910841 Number or Symbol Time of its Production for Registration. To whom given. 3953090 robate of her Will 10th april 1941. on granted to alice Marie Colleger Edgar arthur Powelltown Spinster, lever of Hurstville New a Official and John & nington Wonga Pars John Bruest Collyer of Kennington Poultry Farmer is in described estate by transfer registered on 16th Udober 1941 and numbered 18355 19 Heristrar of Titles Ronald Geofrey Smiley, Cabinet Haker and Joyce Hazel Smiley, Haviel Woman both of 5 Dickens Street Goorabbin are now Ojoint prom estate by transfer registers on and numbered **MORTGAGE TO** No. E 97019 CANCELLED SEE SECOND EDITION WHICH IS ISSUED PURSUANT TO SECTION 32 (2) ACT 6399 REGISTERED. 23rd April 1982 No. J 899871 LRS, CANCELLED FIRST EDITION