

Copyright State of Victoria. No part of this publication may be reproduced except as permitted by the Copyright Act 1968 (Cth), to comply with a statutory requirement or pursuant to a written agreement. The information is only valid at the time and in the form obtained from the LANDATA REGD TM System. None of the State of Victoria, its agents or contractors, accepts responsibility for any subsequent publication or reproduction of the information.

The Victorian Government acknowledges the Traditional Owners of Victoria and pays respects to their ongoing connection to their Country, History and Culture. The Victorian Government extends this respect to their Elders, past, present and emerging.

HISTORICAL SEARCH STATEMENT

Land Use Victoria

Page 1 of 4

Produced 23/11/2024 04:13 PM

Volume 9073 Folio 710

Folio Creation: Created as paper folio continued as computer folio

Parent title Volume 08061 Folio 949

THE IMAGE OF THE FOLIO CEASED TO BE THE DIAGRAM LOCATION ON 14/09/2002 05:01:26 AM

RECORD OF HISTORICAL DEALINGS

Date Lodged for Date Recorded Dealing Imaged Dealing Type and

Registration on Register Details

RECORD OF VOTS DEALINGS

Date Lodged for Date Recorded Dealing Imaged

Registration on Register

CONVERT PCT AND NOMINATE ECT TO LODGEMENT CASE

LC Id: 801746

Removed by Dealing AN094343E

DISCHARGE OF MORTGAGE

AFFECTED ENCUMBRANCE(S) AND REMOVED MORTGAGE(S)

MORTGAGE W585119X

STATEMENT END

VOTS Snapshot

VOLUME 09073 FOLIO 710 124062347663E Produced 12/09/2016 12:18 pm

LAND DESCRIPTION

Lot 1 on Title Plan 146386V (formerly known as Lot 2 on Plan of Subdivision 021576).

PARENT TITLE Volume 08061 Folio 949 Created by instrument F463772 18/09/1974

REGISTERED PROPRIETOR

Estate Fee Simple Joint Proprietors ALAN JOHN ALEXANDER HASSAN

Title 9073/710 Page 1 of 4



Copyright State of Victoria. No part of this publication may be reproduced except as permitted by the Copyright Act 1968 (Cth), to comply with a statutory requirement or pursuant to a written agreement. The information is only valid at the time and in the form obtained from the LANDATA REGD TM System. None of the State of Victoria, its agents or contractors, accepts responsibility for any subsequent publication or reproduction of the information.

The Victorian Government acknowledges the Traditional Owners of Victoria and pays respects to their ongoing connection to their Country, History and Culture. The Victorian Government extends this respect to their Elders, past, present and emerging.

HISTORICAL SEARCH STATEMENT

Land Use Victoria

Page 2 of 4

KATHLEEN MARIE HASSAN both of 26 DUDLEY RD WONGA PARK U298189L 08/07/1996

ENCUMBRANCES, CAVEATS AND NOTICES

MORTGAGE W585119X 09/02/2000 NATIONAL AUSTRALIA BANK LTD

Any encumbrances created by Section 98 Transfer of Land Act 1958 or Section 24 Subdivision Act 1988 and any other encumbrances shown or entered on the plan set out under DIAGRAM LOCATION below.

DIAGRAM LOCATION

SEE TP146386V FOR FURTHER DETAILS AND BOUNDARIES

Paper Title Images

9073/710 - Version 1, Date 25/02/2000

Title 9073/710 Page 2 of 4

S

VOL

ORIGINAL

NOT TO BE TAKEN FROM THE OFFICE OF TITLES



REGISTER BOOK

VOL. 9073 FOL. 710

Certificate of Title

UNDER THE "TRANSFER OF LAND ACT"

DATED the 18th day of September 1974

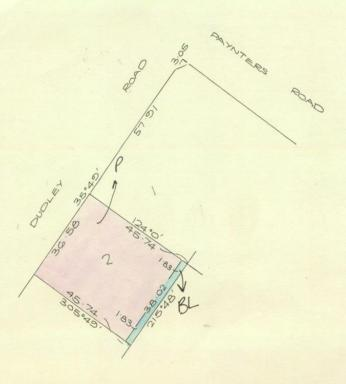


Assistant Registrar of Titles



ENCUMBRANCES REFERRED TO

As to the land coloured blue - - - THE EASEMENTS (if any) existing over the same by virtue of Section 98 of the Transfer of Land Act - - - - -





ZEALAND BANKING CROUP LIMITED

Registrod 6 thirdecember 1975 The True Title of The True Title of The Title of




RALPH CECIL YORKE of 10 Waverley Avenue

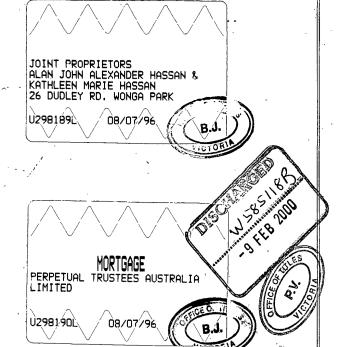
Ivanhoe Company Director is now the proprietor

Registered 29th January 1976

No.G12428







MORTGAGE

NATIONAL AUSTRALIA BANK LIMITED

09/02/00 W585119X





T09073-710-1-0