

Copyright State of Victoria. No part of this publication may be reproduced except as permitted by the Copyright Act 1968 (Cth), to comply with a statutory requirement or pursuant to a written agreement. The information is only valid at the time and in the form obtained from the LANDATA REGD TM System. None of the State of Victoria, its agents or contractors, accepts responsibility for any subsequent publication or reproduction of the information.

The Victorian Government acknowledges the Traditional Owners of Victoria and pays respects to their ongoing connection to their Country, History and Culture. The Victorian Government extends this respect to their Elders, past, present and emerging.

HISTORICAL SEARCH STATEMENT

Land Use Victoria

Page 1 of 5

Produced 21/11/2024 10:57 PM

Volume 9635 Folio 598

Folio Creation: Created as paper folio continued as computer folio

Parent title Volume 04296 Folio 011

RECORD OF HISTORICAL DEALINGS

Date Lodged for Registration	Date Recorded on Register	Dealing	Imaged	Dealing Type and Details
01/01/1700	29/08/1995	PS346507J	Y	Cancelled by PS346507J

RECORD OF VOTS DEALINGS

Date Lodged for Date Recorded Dealing Imaged Registration on Register

STATEMENT END

VOTS Snapshot

NIL

Paper Title Images

9635/598 - Version 0, Date 22/03/1999

Title 9635/598 Page 1 of 5

Delivered by LANDATA®, timestamp 21/11/2024 22:57 Page 1 of 4

ORIGINAL

NOT TO BE TAKEN FROM THE OFFICE OF TITLES



CANCELLED

REGISTER BOOK

VOL. 9635 FOL. 598

Certificate of Title

P.J

UNDER THE "TRANSFER OF LAND ACT"

RONALD GEOFREY SMILEY and JOYCE HAZEL SMILEY both of Paynters Road Wonga Park are JOINT PROPRIETORS of an estate in fee simple subject to the encumbrances --- notified hereunder in so much as lies above the depth of 15.24 METRES below - -- the surface of all that land in the Parish of Warrandyte County of Evelyn - - - being Lot 1 on Plan of Subdivision No. 2008887 which land is shown enclosed -- by continuous lines on the map hereon and identified by that lot number - - - --

Issued under Regulation 10 -

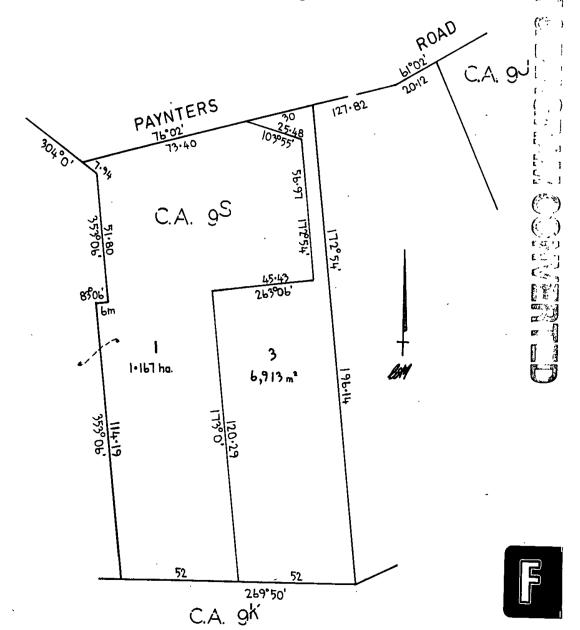
Derived From Vol.<u>4296</u>Fol<u>.011</u> 7/10/'85

1961h

PCTORIA

Assistant Registrar of Titles

ENCUMBRANCES



PIAN PSSABSOLD
AFFECTS LAND HEREIN

SHIRE OF LILLYDALE HAS PURSUANT TO

SECTION 10(1) OF THE LAND ACQUISITION AND

COMPENSATION ACT 1986 NOTIFIED THE SERVICE

PART OF

OF NOTICE OF INTENTION TO ACQUIRE/THE LAND

HEREIN PURSUANT TO SECTION 6 OF THE ACT

AND HAS NOMINATED THE ADDRESS HEREUNDER

FOR THE SERVICE OF NOTICES PURSUANT TO

SECTION 12(2) OF THAT ACT

DATE OF SERVICE OF NOTICES

SHIRE OFFICES

ANDERSON ST. LILYDALE 3140

DATED 21/8/91

R503900L

CREATION OF EASEMENT

REGISTERED 22/1/92

R743869N

Delivered by LANDATA®, timestamp 21/11/2024 22:57 Page 2 of 4



DATA VERIFIED
28 AUG 1993

CANCELLED NO. PS 346 SO7 J



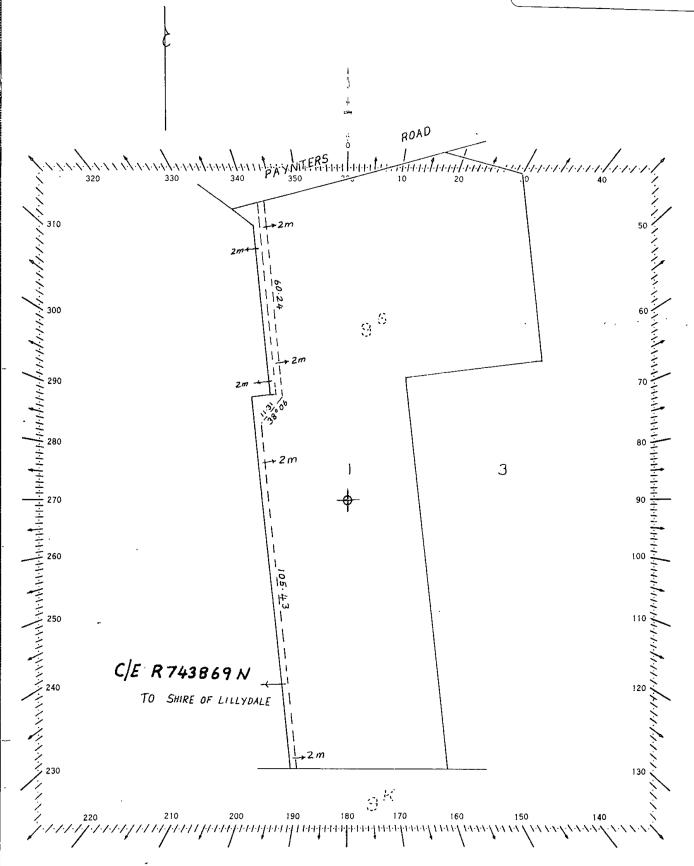


T09635-598-1-1


SCALE / / / 0.0.0

Volume 9635 Folio 598





Delivered by LANDATA®, timestamp 21/11/2024 22:57 Page 4 of 4



intentionally Blank