Imaged Document Cover Sheet

The document following this cover sheet is an imaged document supplied by LANDATA®, Secure Electronic Registries Victoria.

Document Type	Cancelled Title
Document Identification	8108/205
Number of Pages	6
(excluding this cover sheet)	
Document Assembled	05/12/2024 07:15

Copyright and disclaimer notice:

© State of Victoria. This publication is copyright and includes confidential information. No part may be reproduced by any process except in accordance with the provisions of the Copyright Act or pursuant to a written agreement. The State of Victoria does not warrant the accuracy or completeness of the information in this publication and any person using or relying upon such information does so on the basis that the State of Victoria shall bear no responsibility or liability whatsoever for any errors, faults, defects or omissions in the information.

The document is invalid if this cover sheet is removed or altered.



Entered in the Register Book

Vol. 8108 Fol. 205

Certificate of Title

UNDER THE "TRANSFER OF LAND ACT 1954"

Nellie Joan Raby of 16 Maple Crescent Camberwell Married Woman is
now the proprietor
of an Estate in Fee-simple subject to the Encumbrances notified hereunder in the surface and down to the depth of Fifty feet below the surface of - the hetched and coloured purple, and blue on the map
on the sheet annexed hereto containing Nineteen acres Two roods One perch and
one-half of a perch or thereabouts being Lots Eleven and 29 on Plan of Subdivision-
. No.32864 lodged in the Office of Titles and being part of Crown Allotment $9^{\rm K}$
Parish of Warrandyte County of Evelyn

Dated the Twenty-ninth thousand nine hundred and fifty-two. day of

July

One

Assistant Registrar of Titles

ENCUMBRANCES REFERRED TO

As to the land coloured blue and blue hatched THE EASEMENTS (if any) existing over the same by virtue of Section 98 ofthe Transfer of Land Act 1954

encumbrance notified hereon has coased to effect the land coloured blue hatched Vide Ap6053|C Sec. 73 7 - 10 - 1285 Agaistant Registrar of Titles

THE MEASUREMENTS ARE IN

This document provides an image of a cancelled folio of the Register. It is a from the register of subsisting information in relation to the land to which it is

Vol. 6714 Fol. 624

CAVEAT No. 13 54 93 LOSSED 6 april 1953

CAVEAT LAPSED AS

FREDERICK JAMES KNEE of Yarra Road Croydon Orchardist is now the proprietor by Transfer A908336 Registered 15th February 1960



TRANSFER AS TO PART No. \$37590
registered /7 August 1960
DANCELLED AS TO PART See Vol. 8326 Fel. 468



TRANSFER AS TO PART No. 5417339

registered 10 44 APIUL 1981

CANCELLED AS TO PART

See Vol. 9435Fol. 795



CREATION OF EASILIERY

Registered 28th May 1984 No.L58018L



CAVEAT NO. M3598027 LODGED -9 JUL 1980

Affecting part of the land berein

CAVEAT WITHDRAWN



CAVEAT NO. M402650 LODGED 4 AUG 1986 Affecting PART OF THE LAND HEREIN PLAN

Caveat transferred to new C/T



CANCELLED AS TO BALANCE.

The following Titles have been issued
Pursuent to Regulation 10 of the
Transfer of Land Act

Transfer of Land Act.
on 20/2/87.9727 Fol. 899
Lots A to B in Vol. 9727 Fol. 900

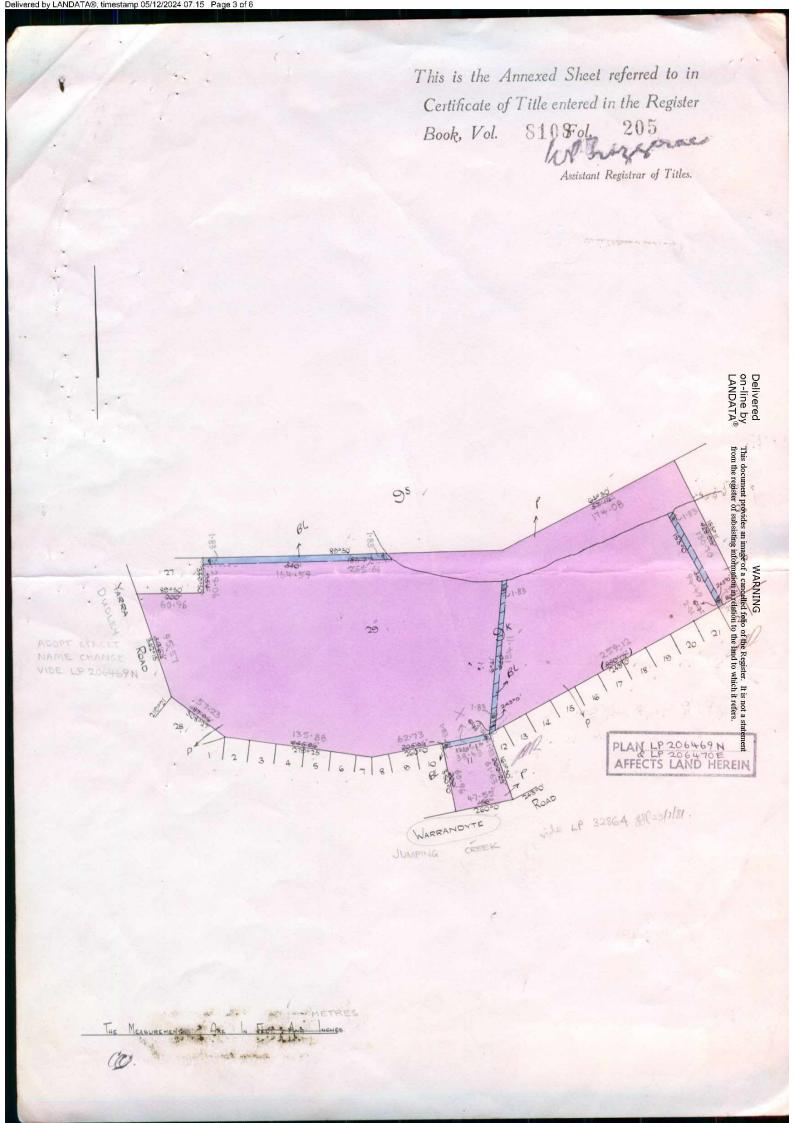
on LP206469N

CANOCLEO






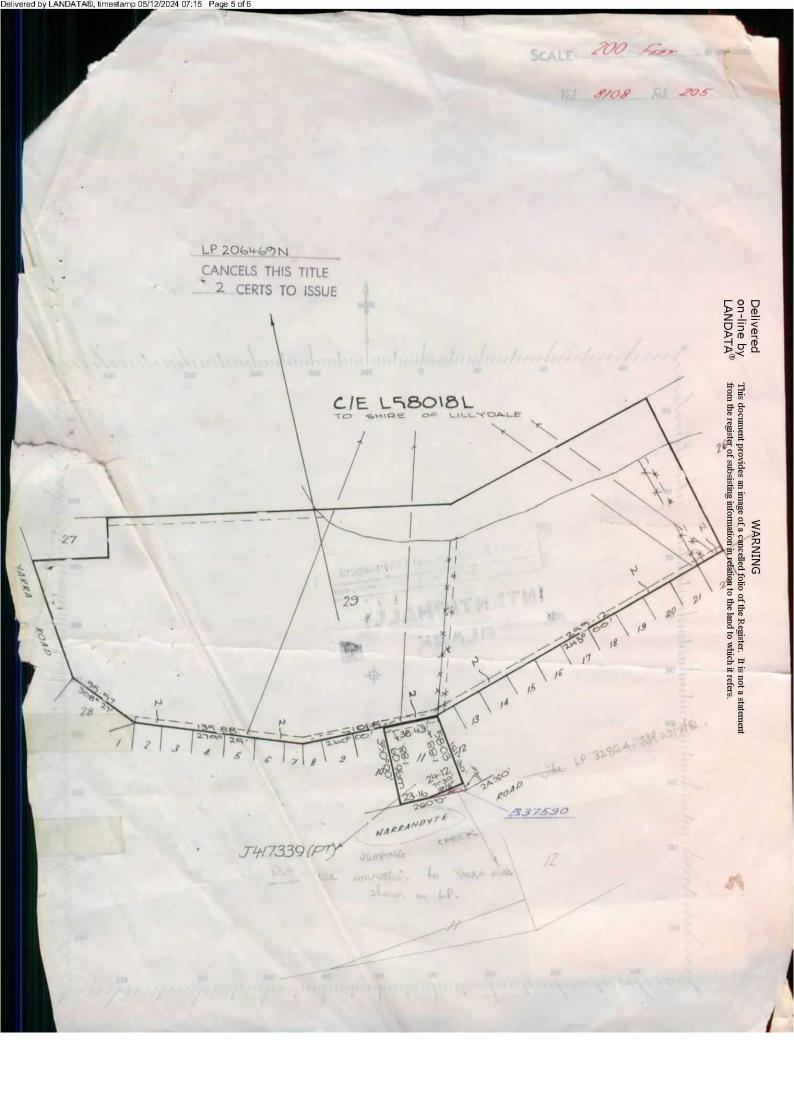
V.8108 F 205




livered by LANDATA®, timestamp 05/12/2024 07:15 Page 4 of







Delivered by LANDATA®, timestamp 05/12/2024 07:15 Page 6 or



INTENTIONALLY BLANK

