

Copyright State of Victoria. No part of this publication may be reproduced except as permitted by the Copyright Act 1968 (Cth), to comply with a statutory requirement or pursuant to a written agreement. The information is only valid at the time and in the form obtained from the LANDATA REGD TM System. None of the State of Victoria, its agents or contractors, accepts responsibility for any subsequent publication or reproduction of the information.

The Victorian Government acknowledges the Traditional Owners of Victoria and pays respects to their ongoing connection to their Country, History and Culture. The Victorian Government extends this respect to their Elders, past, present and emerging.

TISIURICAL SEARCH STATEMENT LAND USE VICLULIA FAUETO	HISTORICAL SEARCH	STATEMENT	Land Use Victoria	Page 1 of 7
--	-------------------	-----------	-------------------	-------------

Produced 07/12/2024 10:45 PM

Volume 8717 Folio 809 Folio Creation: Created as paper folio continued as computer folio Parent title Volume 06714 Folio 624

THE IMAGE OF THE FOLIO CEASED TO BE THE DIAGRAM LOCATION ON 23/05/2002 05:01:59 AM

### RECORD OF HISTORICAL DEALINGS

Date Lodged for	Date Recorded	Dealing	Imaged	Dealing Type and
Registration	on Register			Details

### RECORD OF VOTS DEALINGS

Date Lodged for Registration	Date Recorded on Register	Dealing	Imaged			
	27/03/2003	AB972402A	Y			
DISCHARGE OF MORTGAGE MORTGAGE(S) REMOVED X530996Q						
27/03/2003	27/03/2003	AB972403X	Y			
TRANSFER OF LAND BY ENDORSEMENT FROM: LISA JANE DE CLER TO: GRAEME NEIL BREWSTER LYNDALL GAYE BREWSTER RESULTING PROPRIETORSHIP: Estate Fee Simple Joint Proprietors GRAEME NEIL BREWSTER LYNDALL GAYE BREWSTER both of 4 DUDLEY ROAD WONGA PARK VIC 3115 AB972403X 27/03/2003						
27/03/2003	27/03/2003	AB972404V	Y			
MORTGAGE OF LAND MORTGAGE AB972404V 27/03/2003 COMMONWEALTH BANK OF AUSTRALIA						
28/06/2019	28/06/2019	AS307571R (E)	Ν			
DISCHARGE OF MORTGAGE AFFECTED ENCUMBRANCE(S) AND REMOVED MORTGAGE(S) MORTGAGE AB972404V						
28/06/2019	28/06/2019	AS307572P (E)	Ν			
TRANSFER OF LAND BY ENDORSEMENT FROM: GRAEME NEIL BREWSTER						



Copyright State of Victoria. No part of this publication may be reproduced except as permitted by the Copyright Act 1968 (Cth), to comply with a statutory requirement or pursuant to a written agreement. The information is only valid at the time and in the form obtained from the LANDATA REGD TM System. None of the State of Victoria, its agents or contractors, accepts responsibility for any subsequent publication or reproduction of the information.

The Victorian Government acknowledges the Traditional Owners of Victoria and pays respects to their ongoing connection to their Country, History and Culture. The Victorian Government extends this respect to their Elders, past, present and emerging.

HISTORICAL SEARCH STATEMENT	Land Use Vi	ctoria Page 2 of 7
LYNDALL GAYE BREWSTER TO: CHRISTOPHER ANDREW GALLOP REBECCA JULE GALLOP RESULTING PROPRIETORSHIP: Estate Fee Simple Joint Proprietors CHRISTOPHER ANDREW GALLOP REBECCA JULE GALLOP both of 4	DUDLEY ROAD WONGA PAI	RK VIC 3115
AS307572P 28/06/2019		
28/06/2019 28/06/2019	AS307573M (E) N	

MORTGAGE OF LAND MORTGAGE AS307573M 28/06/2019 WESTPAC BANKING CORPORATION

STATEMENT END

#### VOTS Snapshot

Volume 08717 Folio 809 124005309316H Produced 27/03/2003 05:15 pm

#### LAND DESCRIPTION

Lot 5 on Plan of Subdivision 080419. PARENT TITLE Volume 06714 Folio 624 Created by instrument LP080419 29/04/1968

#### REGISTERED PROPRIETOR

Estate Fee Simple Sole Proprietor LISA JANE DE CLER of 4 DUDLEY RD WONGA PARK 3115 X530995T 13/06/2001

# ENCUMBRANCES, CAVEATS AND NOTICES

MORTGAGE X530996Q 13/06/2001 NATIONAL AUSTRALIA BANK LIMITED

Any encumbrances created by Section 98 Transfer of Land Act 1958 or Section 24 Subdivision Act 1988 and any other encumbrances shown or entered on the plan or imaged folio set out under DIAGRAM LOCATION below.

#### DIAGRAM LOCATION

SEE LP080419 FOR FURTHER DETAILS AND BOUNDARIES

# Paper Title Images

8717/809 - Version 1, Date 26/06/2001



Copyright State of Victoria. No part of this publication may be reproduced except as permitted by the Copyright Act 1968 (Cth), to comply with a statutory requirement or pursuant to a written agreement. The information is only valid at the time and in the form obtained from the LANDATA REGD TM System. None of the State of Victoria, its agents or contractors, accepts responsibility for any subsequent publication or reproduction of the information.

The Victorian Government acknowledges the Traditional Owners of Victoria and pays respects to their ongoing connection to their Country, History and Culture. The Victorian Government extends this respect to their Elders, past, present and emerging.

HISTORICAL SEARCH STATEMENT

Land Use Victoria

Page 3 of 7

NOT TO BE TAKEN FROM THE OFFICE OF TITLES

RIGINAL



REGISTER BOOK

VOL. 8717 FOL. 809

Gertificate of Gitle

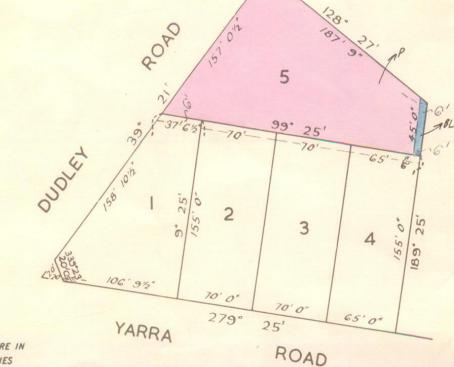
UNDER THE "TRANSFER OF LAND ACT'

ARTHUR EDWARD HEDGMAN DAVIS of Wonga Park Post Office Storekeeper is theproprietor of an estate in fee simple subject to the encumbrances notified-hereunder in so much as lies above the depth of Fifty feet below the surface of ALL THAT piece of land coloured on the map hereon being Lot 5 on Plan of Subdivision No.80419 Parish of Warrandyte County of Evelyn - - - - -

Issued under Regulation 12 on the approval of the above Plan of Subdivision-

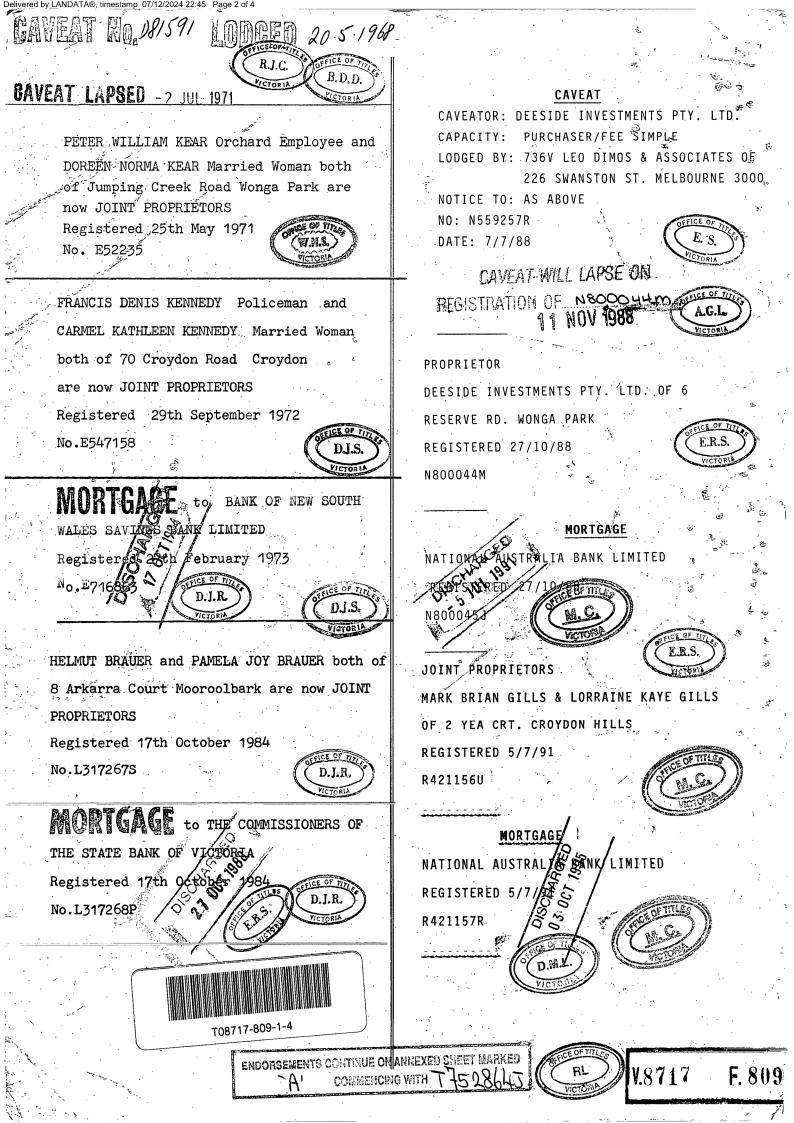
VICTORI

Assistant Registrar of Titles ENCUMBRANCES REFERRED TO As to any land coloured blue -<u>ANY EASEMENTS</u> implied under Section 98 of \ the Transfer of Land Act -

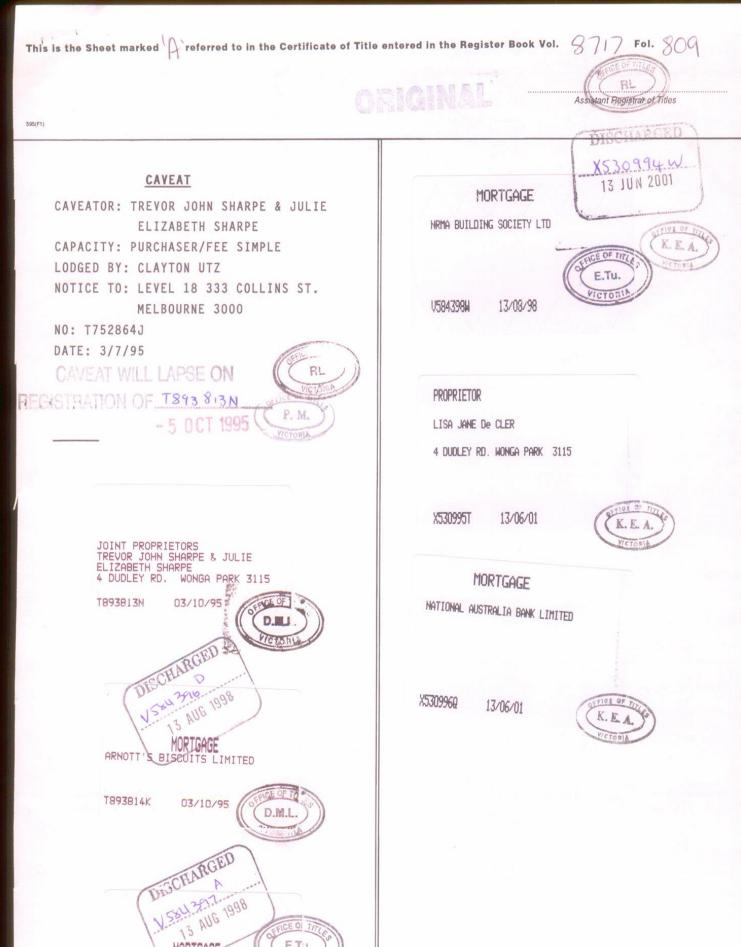


MEASUREMENTS ARE IN FEET AND INCHES DERIVED FROM VOL.6714 FOL.624 29.4.'68.

ov LANDATA®, timestamo



Delivered by LANDATA®, timestamp 07/12/2024 22:45 Page 3 of 4



T978275M 29/11/95

AUSTRALIA AND NEW ZEALAND BANKING GROUP LIMITED

MORTGAGE

CE OI TIT

E.T.

OF TIT B.J.

