## **Imaged Document Cover Sheet**

The document following this cover sheet is an imaged document supplied by LANDATA®, Secure Electronic Registries Victoria.

Document Type	Cancelled Title
Document Identification	8489/502
Number of Pages	4
(excluding this cover sheet)	
Document Assembled	07/01/2025 09:41

## Copyright and disclaimer notice:

© State of Victoria. This publication is copyright and includes confidential information. No part may be reproduced by any process except in accordance with the provisions of the Copyright Act or pursuant to a written agreement. The State of Victoria does not warrant the accuracy or completeness of the information in this publication and any person using or relying upon such information does so on the basis that the State of Victoria shall bear no responsibility or liability whatsoever for any errors, faults, defects or omissions in the information.

The document is invalid if this cover sheet is removed or altered.

NOT TO BE TAKEN FROM THE OFFICE OF TITLES



VOL. 8489 FOL. 502

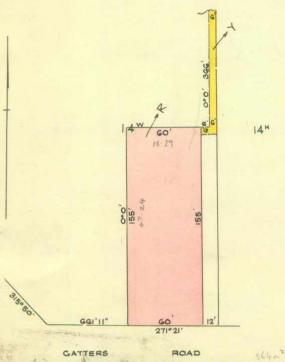
CARMELINA BUCETO of Gatters Road Croydon Married Woman is now the proprietor of an estate in fee simple subject to the encumbrances notified hereunder in - -ALL THAT piece of Land delineated and coloured red on the map in the margin - -

DATED the 27th day of December 1963.

wastina

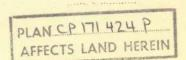
Assistant Registrar of Titles

**ENCUMBRANCES** REFERRED



GATTERS

ROAD



Derived from Vol.6860 Fol.925 B831904

This document provides an image of a cancelled folio of the Register. It is not a statement from the register of subsisting information in relation to the land to which it refers.

TRANSFER AS TO PART No. 940 5027

registered -1 SEP 1989 CANCERLUD AS TO PART See Vol. 9965 Fol. 564



CANCELLED to balance

PURSE IN I PLAN OF CONSOLIDATION
No. C.P. 1714241

9970 - 245

1 7 AUG 1990



CANCELED



F. 502 V8489

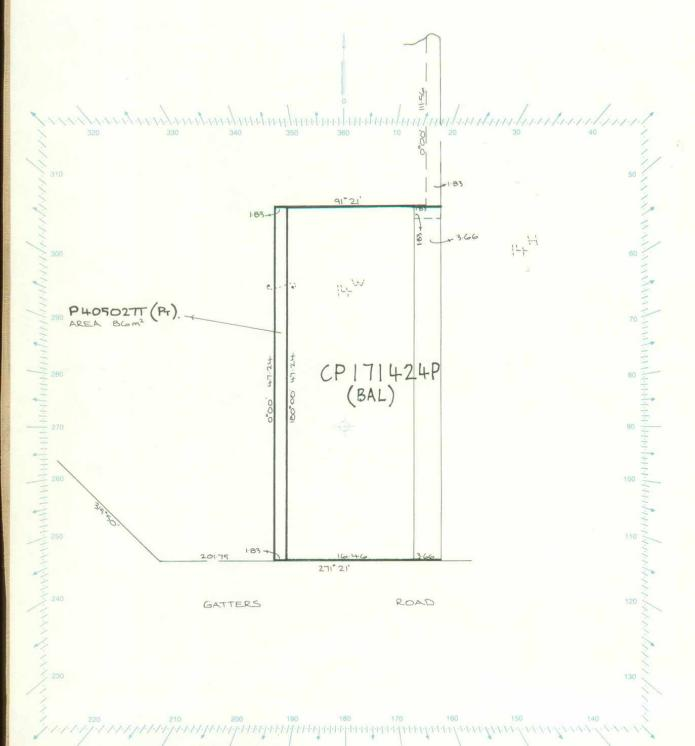
SCALE

Volume 8489 Folio 502



WARNING

This document provides an image of a cancelled folio of the Register. It is not a statement from the register of subsisting information in relation to the land to which it refers.



elivered by LANDATA®, timestamp 07/01/2025 09:41 Page 4 o

