

Copyright State of Victoria. No part of this publication may be reproduced except as permitted by the Copyright Act 1968 (Cth), to comply with a statutory requirement or pursuant to a written agreement. The information is only valid at the time and in the form obtained from the LANDATA REGD TM System. None of the State of Victoria, its agents or contractors, accepts responsibility for any subsequent publication or reproduction of the information.

The Victorian Government acknowledges the Traditional Owners of Victoria and pays respects to their ongoing connection to their Country, History and Culture. The Victorian Government extends this respect to their Elders, past, present and emerging.

HISTORICAL SEARCH	STATEMENT	Land Use Victoria	Page 1 of 6
HIDIORICIH DHRCH			1 490 1 01 0

Produced 09/02/2025 10:54 AM

Volume 8969 Folio 115 Folio Creation: Created as paper folio continued as computer folio Parent title Volume 08950 Folio 713

THE IMAGE OF THE FOLIO CEASED TO BE THE DIAGRAM LOCATION ON 09/05/2003 05:17:37 AM

RECORD OF HISTORICAL DEALINGS

Date Lodged for	Date Recorded	Dealing	Imaged	Dealing Type and
Registration	on Register			Details

RECORD OF VOTS DEALINGS

Date Lodged for Registration	Date Recorded on Register	Dealing	Imaged		
09/10/2017	09/10/2017	AQ328422J (O)	Y		
TRANSFER OF LAND FROM: MARIA DI MANI TO: JESS CORFIEL LAUREN RUBY T	NO D BOURKE				
Estate Fee S Joint Propri JESS COR LAUREN R	etors FIELD BOURKE	f yarra road wong	A PARK VIC 3115		
09/10/2017	09/10/2017	AQ328423G (O)	Y		
MORTGAGE OF LAND MORTGAGE AQ328423G 09/10/2017 WESTPAC BANKING CORPORATION					
06/06/2023	06/06/2023	AW907707M (E)	Ν		
DISCHARGE OF MORTGAGE AFFECTED ENCUMBRANCE(S) AND REMOVED MORTGAGE(S) MORTGAGE AQ328423G					
06/06/2023	06/06/2023	AW907708K (E)	Ν		
MORTGAGE OF LAND MORTGAGE AW907708K 06/06/2023 AUSTRALIA AND NEW ZEALAND BANKING GROUP LTD					
03/11/2023	03/11/2023	AX421715M (E)	Ν		
CAVEAT CAVEAT AX421715M 03/11/2023 Caveator					



Copyright State of Victoria. No part of this publication may be reproduced except as permitted by the Copyright Act 1968 (Cth), to comply with a statutory requirement or pursuant to a written agreement. The information is only valid at the time and in the form obtained from the LANDATA REGD TM System. None of the State of Victoria, its agents or contractors, accepts responsibility for any subsequent publication or reproduction of the information.

The Victorian Government acknowledges the Traditional Owners of Victoria and pays respects to their ongoing connection to their Country, History and Culture. The Victorian Government extends this respect to their Elders, past, present and emerging.

HISTORICAL SEARCH	STATEMENT	Land Use Victoria	Page 2 of 6
HIDIOKICAH DEAKCH	DIVIDUT		1 age 2 01 0

TREVOR BOURKE Grounds of Claim AGREEMENT WITH THE FOLLOWING PARTIES AND DATE. Parties THE REGISTERED PROPRIETOR(S) Date 23/04/2021 Estate or Interest INTEREST AS CHARGEE Prohibition ABSOLUTELY Lodged by SGM LEGAL Notices to JULES MARRA of SUITE 306 LEVEL 3 89 HIGH STREET KEW VIC 3101

STATEMENT END

VOTS Snapshot

VOLUME 08969 FOLIO 115 124068508395G Produced 09/10/2017 03:13 pm

LAND DESCRIPTION

Lot 1 on Title Plan 575975F (formerly known as part of Lot 1 on Plan of Subdivision 097221). PARENT TITLE Volume 08950 Folio 713 Created by instrument LP097221 16/04/1973

REGISTERED PROPRIETOR

Estate Fee Simple Sole Proprietor MARIA DI MANNO of YARRA ROAD WONGA PARK H497151 27/04/1979

ENCUMBRANCES, CAVEATS AND NOTICES

Any encumbrances created by Section 98 Transfer of Land Act 1958 or Section 24 Subdivision Act 1988 and any other encumbrances shown or entered on the plan set out under DIAGRAM LOCATION below.

DIAGRAM LOCATION

SEE TP575975F FOR FURTHER DETAILS AND BOUNDARIES

Paper Title Images

8969/115 - Version 0, Date 09/03/2000

Delivered by LANDATA®, timestamp 09/02/2025 10:54 Page 1 of 4

8969 FOL.

VOL.

ORIGINAL NOT TO BE TAKEN FROM THE OFFICE OF TITLES



REGISTER BOOK

VOL. 8969 FOL. 115

Gertificate of Title

UNDER THE "TRANSFER OF LAND ACT"

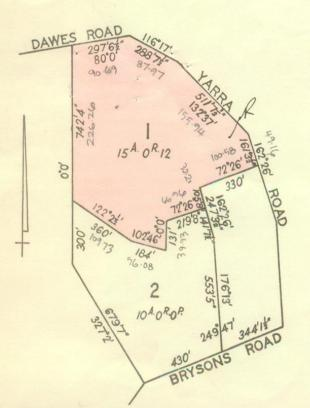
Issued under Regulation 12 on the approval of the ---above Plan of Subdivision--

36far



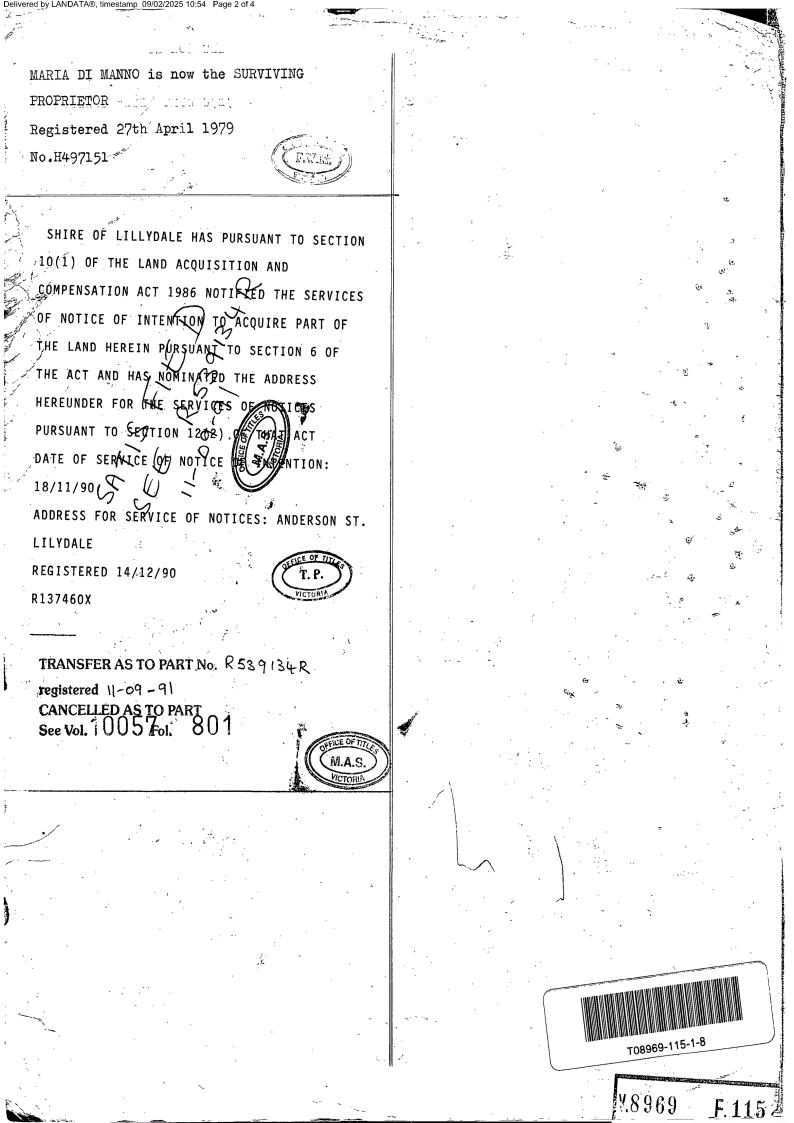
Assistant Registrar of Titles ENCUMBRANCES REFERRED TO

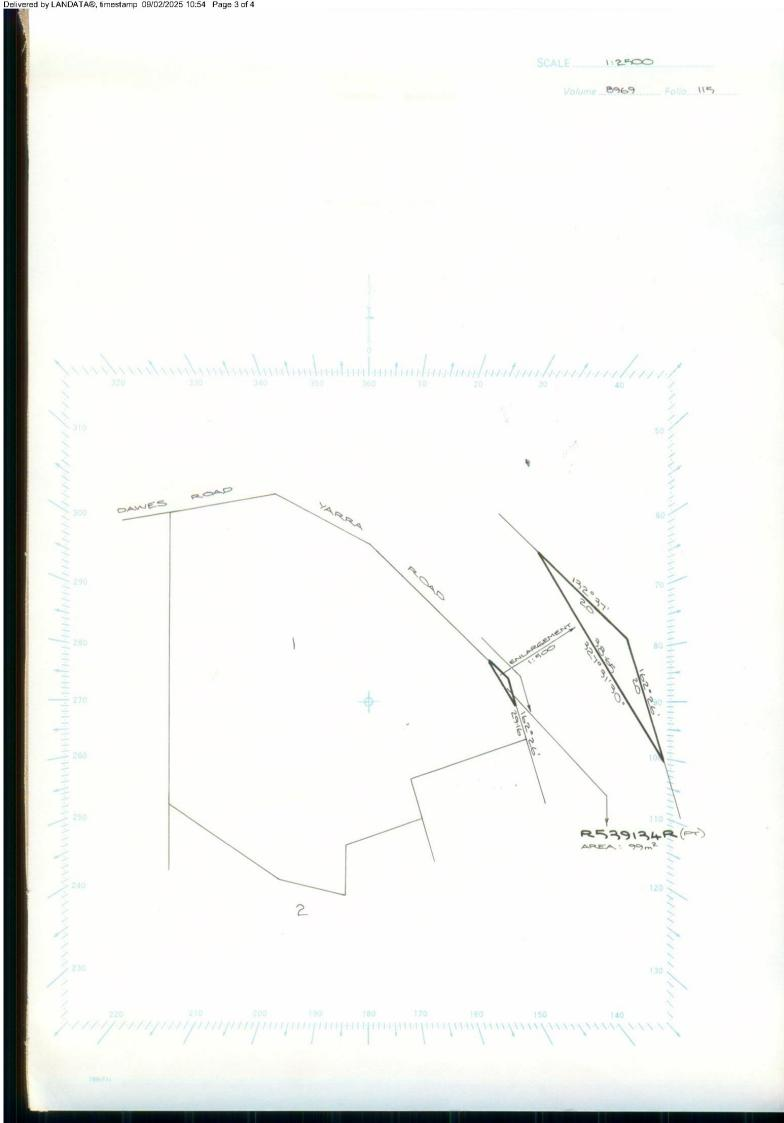
> MORTGAGE E.555665 THE ABOVE MORTGAGE IS DISCHARGED 3 0 JUL 1973



DERIVED FROM VOL.8950 FOL.713 16/4/'73.

MEASUREMENTS ARE IN





. û.

Natural Resources and Environment

BLANK

T089