For more information visit ptv.vic.gov.au or call 1800 800 007.

If you're deaf, or have a hearing or speech impairment, contact us through the National Relay Service for more information, visit relayservice.gov.au

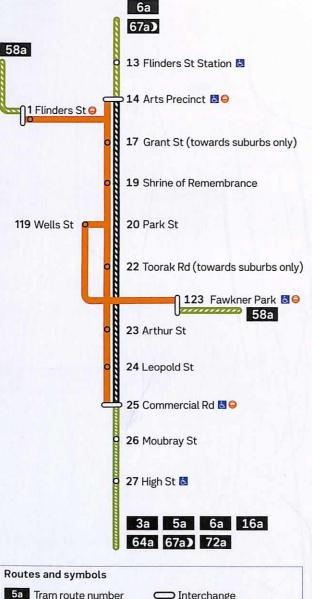
6:0:3

For information in other languages:

عربي	9321 5440	Español	9321 5447
Việt-ngữ	9321 5449	සිංහල	9321 5446
Ελληνικά	9321 5443	हिन्दी	9321 5442
Italiano	9321 5444	ਪੰਜਾਬੀ	9321 5445
普通話	9321 5454	廣東話	9321 5441

If your language isn't listed visit ptv.vic.gov.au/languages or call 9321 5450.

Getting around St Kilda Road



No trams

Accessible tram stop

Route 3a (runs on weekends only) Tram line

Standby taxi pickup zone

O Tram stop

Night Network

Replacement bus stop

Not to scale, not all stops shown

Tram replacement bus

What's happening?

Buses replace trams along St Kilda Road including Route 58, as we continue to build the Metro Tunnel and the new Anzac Station (opening 2025).

These works include the realignment of tram tracks between Stop 20 Park St and Stop 22 Toorak Rd. The new Anzac Station tram stop will be operational at Stop 20 from 7am Saturday 17 December.

Your journey may be affected during these works, so plan ahead, consider alternative travel options and allow extra time. Traffic congestion is expected, so drivers and cyclists are encouraged to avoid the area if possible.



Pedestrians

Street closures and detours will be in place. Follow signage in the area to get around the work zone.

Alternative travel options

Sandringham Line trains can be accessed from:

Route 3, 3a, 16: Stop 38 Balaclava Station

Route 5, 64: Stop 32 Chapel St (Windsor Station) Route 67: Stop 44 Elsternwick Station

Route 6: Stop 30 Prahran Station

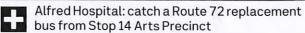
Route 58: Stop 127 South Yarra Station

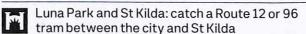
Cranbourne, Frankston, Pakenham line trains can be accessed from:

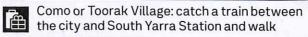
Route 72: Stop 37 Toorak Station

Route 58: Stop 127 South Yarra Station

Key destinations and best alternatives from city









Prahran Market: catch a train between the city and Prahran Station and walk



VICTORIA'S BIG BUILD

Buses replace trams along St Kilda Road and Route 58

3am Sunday 27 November to 7am Saturday 17 December 2022







Authorised by the Victorian Government, 1 Treasury Place, Melbourne

Service changes during Metro Tunnel works

3am Sunday 27 November to 7am Saturday 17 December



If you are travelling to or beyond Stop 14 Arts
Precinct from the city, take any Route 6a or 67a
tram along Swanston Street.

Route 1 trams are unaffected.



Buses replace trams along St Kilda Road including **Route 58** at varying times.

Refer to the quick reference table below for details.



Tram replacement buses are low-floor depending on availability. If you need assistance, please speak to our customer service team or alert your driver.



Scan code to track your replacement bus or visit yarratrams.com.au/ service-changes

Quick reference by tram route

Tram route	Buses replace trams between	Time and date	
3 3a 5 16 64 72	Stop 14 Arts Precinct and Stop 25 Commercial Rd	First tram Sunday 27 November to 3am Saturday 17 December	
58	Stop 1 Flinders St and Stop 123 Fawkner Park		
67)	Stop 14 Arts Precinct and Stop 30 St Kilda Junction	Sunday 27 November and Saturday 17 December, 3am to 7am each day	
	Stop 14 Arts Precinct and Stop 25 Commercial Rd	7am Sunday 27 November to 8pm Tuesday 6 December Wednesday 7 December and Thursday 8 December, first tram to 8pm each day	
		First tram Friday 9 December to 3am Saturday 17 December	
	Stop 14 Arts Precinct and Carnegie	Tuesday 6 December to Thursday 8 December, 8pm to last tram each day	

For more information and to plan your journey visit **ptv.vic.gov.au**Find out more about the Metro Tunnel Project at **metrotunnel.vic.gov.au**



Service changes during Metro Tunnel works

3am Sunday 27 November to 7am Saturday 17 December



If you are travelling to or beyond Stop 14 Arts Precinct from the city, take any **Route 6a** or **67a** tram along Swanston Street.

Route 1 trams are unaffected.



Buses replace trams along St Kilda Road including **Route 58** at varying times.

Refer to the quick reference table below for details.



Tram replacement buses are low-floor depending on availability. If you need assistance, please speak to our customer service team or alert your driver.



Scan code to track your replacement bus or visit yarratrams.com.au/ service-changes

Quick reference by tram route

Tram route	Buses replace trams between	Time and date	
3 3a 5 16 64 72	Stop 14 Arts Precinct and Stop 25 Commercial Rd	First tram Sunday 27 November to 3am Saturday 17 December	
58	Stop 1 Flinders St and Stop 123 Fawkner Park		
67)	Stop 14 Arts Precinct and Stop 30 St Kilda Junction	Sunday 27 November and Saturday 17 December, 3am to 7am each day	
	Stop 14 Arts Precinct and Stop 25 Commercial Rd	7am Sunday 27 November to 8pm Tuesday 6 December Wednesday 7 December and Thursday 8 December, first tram to 8pm each day	
		First tram Friday 9 December to 3am Saturday 17 December	
	Stop 14 Arts Precinct and Carnegie	Tuesday 6 December to Thursday 8 December, 8pm to last tram each day	

For more information and to plan your journey visit **ptv.vic.gov.au**Find out more about the Metro Tunnel Project at **metrotunnel.vic.gov.au**

